Appendix Vol I.37 Neptune Township

Please find below the following documents specific to this jurisdiction that have been included as part of the plan update process.

- Summary Sheet
- Mitigation Action Table
- Mitigation Action Worksheets
- Capability Assessment
- Flood Zone Map
- Sea Level Rise Vulnerability Map
- Meeting Material



NFIP Statistics

761 Polices In-force

396 Total Losses

\$22,901,625 Total Payments

19 Number of RL Properties

Number Mitigated RL Properties

46 RL - Total Losses

\$2,242,882 RL - Total Paid



Number of SRL Properties

Number Mitigated SRL Properties

SRL - Total Losses

\$0 SRL - Total Paid

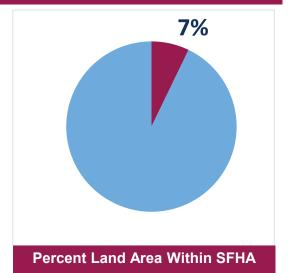
Critical Facilities



50 Critical Facilities

1 Critical Infrastructure

,836 Historic & Cultural Resources



22

Total Mitigation Actions

2



Education and Awareness Programs

12



Structure and Infrastructure Projects

O



Local Plans and Regulations

8



Natural Systems Protection



23 SV Population At Risk (2017)

341 Population at Risk (2017)

_					•	•
M	ant	une, ˈ		Inch	In	Ot.
М	CUL	ulic.	$\mathbf{I} \cup \mathbf{M}$	MISH	IU	UI

Monmouth County HMP Mitigation Action Summary

Community Action #	Action Name	Action Description	Action Category	Action Type	Hazard(s) Addressed	Priority	Ease of Implementation	Responsible Party	Potential Funding Sources	Cost Estimate	Timeline	Action Status
37_01	Purchase and Install a Generator at North Island Pump Station	Create elevated platform for new emergency generator to service pump station.		Structure and Infrastructure Project	Flood, Nor'easter, Hurricane and Tropical Storm, Storm Surge			Neptune Township Engineering Department/Nept une Sewer		\$18,500.00		Completed
37_02	De-snag and Desilt Wesley Lake	Remove/desilt the lake.	Maintenance/Respon se/Recovery	Natural Systems Protection	Flood, Hurricane and Tropical Storm, Storm Surge	Medium	Low	Township Engineering	Municipal budget	\$1,500,000.00	5 + years	New
37_03	Construct an Elevated Bulkhead and a Living Shoreline Around Wesley Lake	Construct or elevate a structural or earth berm bulkhead around the lake along with a living shoreline.	Mitigation - Risk Reduction	Natural Systems Protection	Flood, Hurricane and Tropical Storm, Storm Surge	High	Medium	Neptune Township Engineering Department; Neptune	FEMA HMA, The Nature Conservancy (TNC)	\$2,500,000.00	2 years	New
37_04	Construct a Living Shoreline along Shark River	Construct a living shoreline along the Shark River, located in the Shark River Hills neighborhood of the Township, connecting into the bordering town of Neptune City.	Mitigation - Continuity of Fuctional Use	Natural Systems Protection	Flood, Nor'easter, Hurricane and Tropical Storm, Storm Surge	Medium	Medium	Neptune Township Engineering Department	FEMA HMA, The Nature Conservancy (TNC)	\$6,000,000.00	1 year	Ongoing
37_05	De-snag and Desilt Fletcher Lake	Remove/desilt the lake.	Maintenance/Respon se/Recovery	Natural Systems Protection	Flood, Nor'easter, Hurricane and Tropical Storm	Medium	Low	Township Engineering	Municipal budget	\$1,500,000.00	5 + years	New
37_06	Construct an Elevated Bulkhead and a Living Shoreline Around Fletcher Lake	Construct or elevate a structural or earth berm bulkhead around the lake along with a living shoreline.	Mitigation - Risk Reduction	Natural Systems Protection	Flood, Nor'easter, Hurricane and Tropical Storm, Storm Surge	High	Medium	Neptune Township Engineering Department; Neptune	FEMA HMA, The Nature Conservancy (TNC)	\$2,500,000.00	2 years	New
37_07	Establish and Install Warning System and Flood Gauges	Install flood gauges with warning lights in rivers and lakes in or near flood-prone areas, specifically along Shark River, Alberta Lake, and Fletcher Lake. Connect the flood gauges to automatically communicate warnings.	Maintenance/Respon se/Recovery	Structure and Infrastructure Project	Flood, Hurricane and Tropical Storm, Storm Surge	Low	Low	Engineering and Planning/OEM	Municipal budget	\$700,000.00	3 years	Ongoing
37_08	Buildings and Infrastructure in	Identify and target properties of willing sellers in Special Flood Hazard Areas or flood-prone areas, especially Repetitive Loss and Severe Repetitive Loss properties, and obtain appraisals and funding for acquisition. Upon acquisition, maintain as dedicated open space.	Mitigation - Risk Reduction	Structure and Infrastructure Project	Flood, Nor'easter, Hurricane and Tropical Storm, Storm Surge	High	Medium	Neptune Township Administration	FEMA HMA	\$1,200,000.00	3 years	Ongoing
37_09	De-snag and Desilt Hollow Brook	Removal of dense overgrown vegetation, dead fallen trees, silt, and sediment from Hallow Brook	Maintenance/Respon se/Recovery	Natural Systems Protection	Flood, Nor'easter, Hurricane and Tropical Storm	Low	Low	Township Engineering, DPW	Municipal budget	\$4,000,000.00	5 + years	New

Thursday, August 6, 2020 Page 1

		T le !	
Ne	ntline	Township	n OT
	ptant,	10001131116	

Monmouth County HMP Mitigation Action Summary

Community Action #	Action Name	Action Description	Action Category	Action Type	Hazard(s) Addressed	Priority	Ease of Implementation	Responsible Party	Potential Funding Sources	Cost Estimate	Timeline	Action Status
37_10	Target Harden Critical Facilities by Installing Surveillance Cameras, Barriers, Window Film, an Access Control System, and/or Bulletproof Glass	Install and improve surveillance equipment and CCTV, barriers, bulletproof glass, access control, window film on entrance-facing access points, and surveillance footprints on the ground for Township schools and municipal buildings.	Maintenance/Respon se/Recovery	Structure and Infrastructure Project	Terrorism	Medium	Low	Township	Homeland Security grants		1 year	New
37_11	Elevate 23 Flood-prone Properties, with a focus on Repetitive Loss and Severe Repetitive Loss Properties	Elevate 23 flood-prone residential properties, especially Repetitive Loss and Severe Repetitive Loss properties.	Mitigation - Risk Reduction	Structure and Infrastructure Project	Flood, Hurricane and Tropical Storm, Storm Surge	High	Medium	Homeowners, Neptune Township Engineering Department,	FEMA HMA	\$57,500.00	1 year	Ongoing
37_12	Construct a Living Shoreline along Seaview Island	Construct a living shoreline along the Seaview Island.	Mitigation - Continuity of Fuctional Use	Natural Systems Protection	Wave Action, Nor'easter, Hurricane and Tropical Storm, Storm Surge	Medium	High	Township Engineering, DPW	FEMA HMA, The Nature Conservancy (TNC)	\$3,000,000.00	5 + years	New
37_13	Purchase and Install Generators for Critical Infrastructure	Generators for stormwater pumps and at the Township EOC center.	Maintenance/Respon se/Recovery	Structure and Infrastructure Project	All Hazards	Low	Low	Township	FEMA HMA	\$100,000.00	2 years	New
37_14	De-snag and Desilt Alberta Lake	Remove/desilt the lake.	Maintenance/Respon se/Recovery	Structure and Infrastructure Project	Flood, Nor'easter, Hurricane and Tropical Storm, Storm Surge	Medium	Low	Neptune Township Engineering Department; Neptune	Municipal budget	\$1,500,000.00	5 + years	Ongoing
37_15	Reconstruct Deteriorating Bulkheads on S. Riverside Drive and Retrofit Stormwater Infrastructure	Reconstruct deteriorating bulkheads, extend drainage pipes, and retrofit storm drains with Tideflex valves.	Mitigation - Continuity of Fuctional Use	Structure and Infrastructure Project	Flood, Nor'easter, Hurricane and Tropical Storm, Storm Surge	Medium	Medium	Neptune Township Engineering Department, Neptune	FEMA HMA	\$2,500,000.00	5 + years	Ongoing
37_16	Retrofit Pump stations with Watertight Doors and/or Windows	Retrofit existing pump stations in flood zones with watertight doors and/or windows.	Mitigation - Risk Reduction	Structure and Infrastructure Project	Flood, Nor'easter, Hurricane and Tropical Storm, Storm Surge	Medium	Medium	Neptune Township Engineering Department/Nept une Sewer	FEMA HMA	\$100,000.00	2 years	Ongoing
37_17	De-snag and Desilt the Shark River Tributary, Jumping Brook, and Musquash Brook	Removal of dense overgrown vegetation, dead fallen trees, silt, and sediment from the Shark River Tributary, Jumping Brook, and Musquash Brook.	Maintenance/Respon se/Recovery	Natural Systems Protection	Flood, Hurricane and Tropical Storm, Storm Surge	Low	Low	Neptune Township, Neptune City, Wall, Belmar, and NJDEP	Municipal budget	\$4,000,000.00	5 + years	Ongoing

Thursday, August 6, 2020 Page 2

			_
No	ntuna	Townshi	n ot
INC		IUWIISIII	

Monmouth County HMP Mitigation Action Summary

Community Action #	Action Name	Action Description	Action Category	Action Type	Hazard(s) Addressed	Priority	Ease of Implementation	Responsible Party	Potential Funding Sources	Cost Estimate	Timeline	Action Status
37_18	Create a Permanent Confined Disposal Facilities (CDF) and Structural Earthen Berm	Identify and target properties that have the characteristics that can be used for a Confined Disposal Facility (CDF) and construct an Earthen Berms out of materials and form a stable slope. Berm to be stabilized with seed.	Maintenance/Respon se/Recovery	Structure and Infrastructure Project	Flood, Hurricane and Tropical Storm, Storm Surge	Low	Medium	Engineering and Planning	Municipal budget	\$350,000.00	2 years	Ongoing
37_19	Desilt and Dredge Shark River	Dredge or pump siltation from entire Shark River Basin to Confined Disposal Facility (CDF).	Maintenance/Respon se/Recovery	Structure and Infrastructure Project	Flood, Hurricane and Tropical Storm, Storm Surge	Medium	Low	Neptune Township, Neptune City, NJDEP, Wall, Belmar, NJDOT	Municipal budget	\$10,000,000.00	1 year	Ongoing
37_20	Create Hazard Overlay Zones and Update ArcGIS Online	Work with GIS Consultant and in-house staff to overlay Special Flood Hazard Zones on Township Maps. Distribute as handouts to residents at Neptune Day, at Township counters, and to Homeowners Associations in Special Flood Hazard Zones. Update ArcGIS online and publish on Township website to increase hazard awareness and evacuation routes.	Administrative	Education and Awareness Programs	Flood, Nor'easter, Hurricane and Tropical Storm, Storm Surge	Low	Low	Neptune Township Engineering Department/GIS Consultant	Municipal budget	\$12,000.00	1 year	Ongoing
37_21	Update ArcGIS Online	Update ArcGIS online and publish on Township website to increase hazard awareness and evacuation routes.	Administrative	Education and Awareness Programs	Flood, Hurricane and Tropical Storm, Storm Surge	High		Neptune Township Engineering Department	FEMA HMA	\$2,000.00	1 year	Withdrawn
37_22	Purchase Stormwater Pumps and Appurtenances	Purchase stormwater pumps and appurtenances to reduce flood risk in the special flood hazard area.	Maintenance/Respon se/Recovery	Structure and Infrastructure Project	Flood, Nor'easter, Hurricane and Tropical Storm, Storm Surge	Low	Low	Neptune Township Engineering Department, DPW	Municipal budget	\$100,000.00	1 year	New

Thursday, August 6, 2020 Page 3

Community Action Number: 37 01

Neptune, Township of

Describing the Action

Action Name: Purchase and Install a Generator at North Island Pump Station

Action Category:

Action Type: Structure and Infrastructure Project

HMA Eligible Activity: Localized Flood Risk Reduction Projects

Action Description: Create elevated platform for new emergency generator to service pump station.

Evaluating the Action

Hazard(s) Addressed: Flood, Nor'easter, Hurricane and Tropical Storm, Storm Surge

Goals: 3, 7

Risk Reduction: Superstorm Sandy highlighted pump stations that are in need of power back up at an elevation that will not avoid

flooding. The existing at-grade emergency generator was flooded beyond repair as a result of storm surge during

Sandy

Technical: Technically feasible. Need planning and local building permit.

Political: Neptune Township Sewer Department and Township Committee in support of project.

Legal: No apparent legal issues; Township owns property.

Environmental: No NJDEP permitting required.

Social: This action does not adversely affect any particular neighborhood, social group or organization. It would serve to

further protect property and infrastructure.

Administrative Capability: Township can administer action.

Local Champion: Neptune Township, Neptune Township Sewer Department

Other Community Objectives: Project furthers the protection of critical infrastructure and local neighborhood by alleviating failure and sewer back-

ups due to flooding.

STAPLEE Evaluation: N/A

Implementing the Action

Cost Estimate: \$18,500.00

Priority:

Scale of Ease of Implementation:

Responsible Party: Neptune Township Engineering Department/Neptune Sewer Department

Local Planning Mechanism: Local Building code

Likely Funding Source(s):

Timeline:

Action Status: Completed

Notes: HMGP grant of \$85k for Generator Improvements.

Additionally, the Township was awarded FEMA 406 Public Assistance funding for repairs to the North Island Pump

Station post-Sandy.

Community Action Number: 37 02

Neptune, Township of

Describing the Action

Action Name: De-snag and Desilt Wesley Lake
Action Category: Maintenance/Response/Recovery

Action Type: Natural Systems Protection
HMA Eligible Activity: Miscellaneous/Other/NA

Action Description: Remove/desilt the lake.

Evaluating the Action

Hazard(s) Addressed: Flood, Hurricane and Tropical Storm, Storm Surge

Goals: 2. 3. 5. 6

Risk Reduction: During Superstorm Sandy significant storm surge flooded areas near Wesley Lake. Both private homes and public

infrastructure were impacted. The removal of silt and sediment will enable the lake to hold more water.

Technical: Technically feasible. Need planning and permitting.

Political: No adverse political ramifications are expected.

Legal: No legal impediments anticipated.

Environmental: No adverse environmental impact anticipated.

Social: Does not adversely affect any particular social group.

Administrative Capability: Borough has sufficient capacity and experience to administer this action

Local Champion: Neptune Township, Wesley Lake Commission, Asbury Park

Other Community Objectives: Adds capacity, reduces flooding, and increases water quality.

STAPLEE Evaluation: N/A

Implementing the Action

Cost Estimate: \$1,500,000.00

Priority: Medium

Scale of Ease of Implementation: Low

Responsible Party: Township Engineering
Local Planning Mechanism: Hazard Mitigation Plan

Likely Funding Source(s): Municipal budget

Timeline: 5 + years

Action Status: New

Notes: Township's top priority; ranked in order from highest priority (this action) to lowest priority.

Community Action Number: 37 03

Neptune, Township of

Describing the Action

Action Name: Construct an Elevated Bulkhead and a Living Shoreline Around Wesley Lake

Action Category: Mitigation - Risk Reduction
Action Type: Natural Systems Protection

HMA Eligible Activity: Localized Flood Risk Reduction Projects

Action Description: Construct or elevate a structural or earth berm bulkhead around the lake along with a living shoreline.

Evaluating the Action

Hazard(s) Addressed: Flood, Hurricane and Tropical Storm, Storm Surge

Goals: 2, 3, 5, 6

Risk Reduction: During Superstorm Sandy significant storm surge flooded areas near Wesley Lake. Both private homes and public

infrastructure were impacted. Superstorm Sandy highlighted gaps in the existing bulkhead system and its associated flood impacts. The areas that need bulkheading reconstruction are areas where there are no existing bulkheads, or the elevations are too low. Backflow of tidewaters into the drainage system at the outfalls creates flooding when the

system is full of tidewater instead of runoff.

Technical: Technically feasible.

Political: No adverse issues anticipated

Legal: No apparent legal issue.

Environmental: NJDEP permitting required.

Social: This action would serve to protect a neighborhood that was severely damaged by Sandy. It would not adversely

affect them, it would further protect them.

Administrative Capability: Township can administer action but will need consultants for permitting and plans.

Local Champion: Neptune Township, Neptune Township Sewer Department, Wesley Lake Commission, Asbury Park, homeowners

Other Community Objectives: Project furthers the protection of critical infrastructure and local neighborhood by alleviate flooding and evacuations.

STAPLEE Evaluation: 12

Implementing the Action

Cost Estimate: \$2,500,000.00

Priority: High

Scale of Ease of Implementation: Medium

Responsible Party: Neptune Township Engineering Department; Neptune Township Committee

Local Planning Mechanism: Hazard Mitigation Plan

Likely Funding Source(s): FEMA HMA, The Nature Conservancy (TNC)

Timeline: 2 years
Action Status: New

Notes: The Township was awarded HMGP funding of \$430,176 for outfall valve and bulkhead installation project.

Community Action Number: 37 04

Neptune, Township of

Describing the Action

Action Name: Construct a Living Shoreline along Shark River

Action Category: Mitigation - Continuity of Fuctional Use

Action Type: Natural Systems Protection

HMA Eligible Activity: Localized Flood Risk Reduction Projects

Action Description: Construct a living shoreline along the Shark River, located in the Shark River Hills neighborhood of the Township,

connecting into the bordering town of Neptune City.

Evaluating the Action

Hazard(s) Addressed: Flood, Nor'easter, Hurricane and Tropical Storm, Storm Surge

Goals: 2, 3, 5, 6

Risk Reduction: Neptune Township is a coastal community with a substantial amount of land within the mapped flood and storm

surge hazard areas. During Superstorm Sandy, significant storm surge flooded areas near the Shark River, Fletcher Lake, Wesley Lake, and Atlantic Ocean. Both private homes and public infrastructure were impacted. Sea Level Rise and climate change will contribute to more frequent and severe flooding and surge events over a larger area.

Climate change will contribute to more frequent and severe weather events.

Technical: Technically feasible. Conceptual plan completed for grants, properties owned by the Township and bordering

municipalities.

Political: Neptune Township, Neptune City, and Belmar support the living shorelines along portions of their boundaries.

Legal: Proposed properties for the living shoreline are owned by the Township.

Environmental: May require NJDEP permitting

Social: This action does not adversely affect any particular neighborhood, social group or organization. The project would be

completely on publicly-owned property. It would serve to further protect property and infrastructure.

Administrative Capability: Township can administer action with help from consultants.

Local Champion: Planning, Emergency Management, Harbor Commission, Governing Bodies, neighborhood groups in favor of project

Other Community Objectives: This action furthers environmental quality, furthers the use of open space preservation, helps support fish habitat.

STAPLEE Evaluation: N/A

Implementing the Action

Cost Estimate: \$6,000,000.00

Priority: Medium
Scale of Ease of Implementation: Medium

Responsible Party: Neptune Township Engineering Department

Local Planning Mechanism: Plans and Specifications

Likely Funding Source(s): FEMA HMA, The Nature Conservancy (TNC)

Timeline: 1 year
Action Status: Ongoing

Notes: Ongoing 2015 action: first phase (design) is complete.

Community Action Number: 37 05

Neptune, Township of

Describing the Action

Action Name: De-snag and Desilt Fletcher Lake

Action Category: Maintenance/Response/Recovery

Action Type: Natural Systems Protection
HMA Eligible Activity: Miscellaneous/Other/NA

Action Description: Remove/desilt the lake.

Evaluating the Action

Hazard(s) Addressed: Flood, Nor'easter, Hurricane and Tropical Storm

Goals: 2, 3, 5, 6

Risk Reduction: During Superstorm Sandy significant storm surge flooded areas near Fletcher Lake. Both private homes and public

infrastructure were impacted. The removal of silt and sediment will enable the lake to hold more water.

Technical: Technically feasible. Need planning and permitting.

Political: No adverse political ramifications are expected.

Legal: No legal impediments anticipated.

Environmental: No adverse environmental impact anticipated.

Social: Does not adversely affect any particular social group.

Administrative Capability: Borough has sufficient capacity and experience to administer this action

Local Champion: Fletcher Lake Commission, HOA, Bradley Beach

Other Community Objectives: Adds capacity, reduces flooding, and increases water quality.

STAPLEE Evaluation: N/A

Implementing the Action

Cost Estimate: \$1,500,000.00

Priority: Medium

Scale of Ease of Implementation: Low

Responsible Party: Township Engineering
Local Planning Mechanism: Hazard Mitigation Plan

Likely Funding Source(s): Municipal budget

Timeline: 5 + years

Action Status: New

Notes:

Community Action Number: 37 06

Neptune, Township of

Describing the Action

Action Name: Construct an Elevated Bulkhead and a Living Shoreline Around Fletcher Lake

Action Category: Mitigation - Risk Reduction
Action Type: Natural Systems Protection

HMA Eligible Activity: Localized Flood Risk Reduction Projects

Action Description: Construct or elevate a structural or earth berm bulkhead around the lake along with a living shoreline.

Evaluating the Action

Hazard(s) Addressed: Flood, Nor'easter, Hurricane and Tropical Storm, Storm Surge

Goals: 2, 3, 5, 6

Risk Reduction: During Superstorm Sandy significant storm surge flooded areas near Fletcher Lake. Both private homes and public

infrastructure were impacted. Superstorm Sandy highlighted gaps in the existing bulkhead system and its associated flood impacts. The areas that need bulkheading reconstruction are areas where there are no existing bulkheads, or the elevations are too low. Backflow of tidewaters into the drainage system at the outfalls creates flooding when the

system is full of tidewater instead of runoff.

Technical: Technically feasible.

Political: Neptune Township Committee, TNHA, OEM, Ocean Grove Homeowners Association.

Legal: No apparent legal issue.

Environmental: NJDEP permitting required.

Social: This action would serve to protect a neighborhood that was severely damaged by Sandy. It would not adversely

affect them, it would further protect them.

Administrative Capability: Township can administer action but will need consultants for permitting and plans.

Local Champion: Neptune Township, Neptune Township Sewer Department, HOA, Fletcher Lake Commission, Bradley Beach

Other Community Objectives: Project furthers the protection of critical infrastructure and local neighborhood by alleviate flooding and evacuations.

STAPLEE Evaluation: 12

Implementing the Action

Cost Estimate: \$2,500,000.00

Priority: High
Scale of Ease of Implementation: Medium

Responsible Party: Neptune Township Engineering Department; Neptune Township Committee

Local Planning Mechanism: Hazard Mitigation Plan

Likely Funding Source(s): FEMA HMA, The Nature Conservancy (TNC)

Timeline: 2 years
Action Status: New

Notes:

Community Action Number: 37 07

Neptune, Township of

Describing the Action

Action Name: Establish and Install Warning System and Flood Gauges

Action Category: Maintenance/Response/Recovery

Action Type: Structure and Infrastructure Project

HMA Eligible Activity: Miscellaneous/Other/NA

Action Description: Install flood gauges with warning lights in rivers and lakes in or near flood-prone areas, specifically along Shark River,

Alberta Lake, and Fletcher Lake. Connect the flood gauges to automatically communicate warnings.

Evaluating the Action

Hazard(s) Addressed: Flood, Hurricane and Tropical Storm, Storm Surge

Goals: 1, 2, 3, 4, 7, 8

Risk Reduction: Residents living and working in flood hazard areas do not always have enough time to prepare and evacuate flood-

prone areas. This warning system would increase public preparedness.

Technical: Technically feasible. Township would have to locate lake or tide gauges on Township-owned property.

Political: Neptune Township Committee Adjacent property owners

Legal: All work would have to be located on Township owned property. AM station would have to be obtained.

Environmental: Local permitting required for post with warning light.

Social: Proposed action will help to warn certain flood prone neighborhoods. These would be strategically be located in 4

separate sectors of the Township.

Administrative Capability: Township can administer would have to prepare bids and specs for radio station and proposed gauges with lights

and warning system tied to radio station.

Local Champion: Neptune Township, Homeowners Associations, TNHA, OEM

Other Community Objectives: Provides advanced warning for people and business to prepare or evacuate to higher ground prior to an event.

Minimizes use of Police and OEM personal for detours and evacuations.

STAPLEE Evaluation: N/A

Implementing the Action

Cost Estimate: \$700,000.00

Priority: Low Scale of Ease of Implementation: Low

Responsible Party: Engineering and Planning/OEM

Local Planning Mechanism: Plans, specifications, technology and infrastructure

Likely Funding Source(s): Municipal budget

Timeline: 3 years
Action Status: Ongoing

Notes: Ongoing 2015 action; the Township is searching for funding.

Community Action Number: 37 08

Neptune, Township of

Describing the Action

Action Name: Acquire and Demolish or Relocate Buildings and Infrastructure in flood-prone areas, with a focus on Repetitive Loss

(RL) and Severe Repetitive Loss (SRL) properties

Action Category: Mitigation - Risk Reduction

Action Type: Structure and Infrastructure Project

HMA Eligible Activity: Property Acquisition and Structure Demolition

Action Description: Identify and target properties of willing sellers in Special Flood Hazard Areas or flood-prone areas, especially

Repetitive Loss and Severe Repetitive Loss properties, and obtain appraisals and funding for acquisition. Upon

acquisition, maintain as dedicated open space.

Evaluating the Action

Hazard(s) Addressed: Flood, Nor'easter, Hurricane and Tropical Storm, Storm Surge

Goals: 2, 3, 6

Risk Reduction: During Superstorm Sandy significant storm surge flooded areas near the Shark River, Fletcher Lake, Wesley Lake,

Lake Alberta, and Atlantic Ocean. Bath private homes and public infrastructure were impacted. Some structures need to be elevated; others in more low-lying areas would seem to be good candidates for acquisition (particularly: Shark River Hills, South Riverside Drive, and Shark River Memorial Park). Sea level rise and climate change will contribute to more frequent and severe flooding and surge events over a larger area. Climate change will contribute

to more frequent and severe weather events.

Technical: Technically feasible. Need appraisals and funding.

Political: Neptune Township Committee, willing property owners.

Legal: Appraisals have to be obtained and negotiations are needed with property owners.

Environmental: Depending on prior use, may have some environmental issues to remediate.

Social: This action would serve to protect a neighborhood that was severely damaged by Sandy. It would serve to have

properties preserved and not be developed in the future as some parcels have approved subdivisions on them.

Administrative Capability: Township can administer action but will need appraisals for properties

Local Champion: Neptune Township, Willing Property Owners

Other Community Objectives: Project furthers the protection of critical infrastructure and local neighborhood by alleviate flooding and evacuations.

STAPLEE Evaluation: 10

Implementing the Action

Cost Estimate: \$1,200,000.00

Priority: High

Scale of Ease of Implementation: Medium

Responsible Party: Neptune Township Administration

Local Planning Mechanism: Appraisals and Attorneys

Likely Funding Source(s): FEMA HMA
Timeline: 3 years

Action Status: Ongoing

Notes: Ongoing 2015 action; Green Acres for funding and Monmouth County Funding: closed by end of May 2019.

Community Action Number: 37 09

Neptune, Township of

Describing the Action

Action Name: De-snag and Desilt Hollow Brook

Action Category: Maintenance/Response/Recovery

Action Type: Natural Systems Protection
HMA Eligible Activity: Miscellaneous/Other/NA

Action Description: Removal of dense overgrown vegetation, dead fallen trees, silt, and sediment from Hallow Brook

Evaluating the Action

Hazard(s) Addressed: Flood, Nor'easter, Hurricane and Tropical Storm

Goals: 2, 3,5,6

Risk Reduction: Debris and siltation in Hallow Brook obstruct flood flows. Limited capacity causes evacuations, road closures,

property damage. During Superstorm Sandy, areas near the Hallow Brook were flooded. Both private homes and

public infrastructure were severely impacted.

Technical: Technically Feasible.

Political: No adverse political ramifications are expected

Legal: No legal impediments anticipated.

Environmental: NJDEP, Army Corp of Engineers, and Freehold Soil Conservation District may require permits.

Social: Does not adversely affect any particular social group.

Administrative Capability: Township has sufficient capacity and experience to administer this action.

Local Champion: Neptune Township and HOA

Other Community Objectives: Adds capacity, reduces flooding, and increases water quality.

STAPLEE Evaluation: N/A

Implementing the Action

Cost Estimate: \$4,000,000.00

Priority: Low Scale of Ease of Implementation: Low

Responsible Party: Township Engineering, DPW

Local Planning Mechanism: Hazard Mitigation Plan

Likely Funding Source(s): Municipal budget

Timeline: 5 + years
Action Status: New

Notes:

Community Action Number: 37 10

Neptune, Township of

Describing the Action

Action Name: Target Harden Critical Facilities by Installing Surveillance Cameras, Barriers, Window Film, an Access Control System,

and/or Bulletproof Glass

Maintenance/Response/Recovery Action Category:

Action Type: Structure and Infrastructure Project

HMA Eligible Activity: Miscellaneous/Other

Action Description: Install and improve surveillance equipment and CCTV, barriers, bulletproof glass, access control, window film on

entrance-facing access points, and surveillance footprints on the ground for Township schools and municipal

buildings.

Evaluating the Action

Hazard(s) Addressed: Terrorism

Goals: 1, 2, 3, 4, 5, 7

Risk Reduction: Schools are the most vulnerable for a terrorist attack.

Technical: Technically feasible.

Political: No adverse political ramifications are expected.

Legal: No legal impediments anticipated; schools are owned by the Township.

Environmental: No adverse environmental impact anticipated

Social: Does not adversely affect any particular social group. Perceived by the public to be a good thing because it supports

local services during emergencies.

Administrative Capability: Township has sufficient capacity and experience to administer this action.

Local Champion: Police, OEM, Schools

Other Community Objectives:

STAPLEE Evaluation: N/A

Implementing the Action

Cost Estimate:

Priority: Medium

Scale of Ease of Implementation:

Responsible Party: Township

Local Planning Mechanism: Hazard Mitigation Plan

Homeland Security grants Likely Funding Source(s):

Timeline: 1 year New

Action Status:

Notes:

Community Action Number: 37 11

Neptune, Township of

Describing the Action

Action Name: Elevate 23 Flood-prone Properties, with a focus on Repetitive Loss and Severe Repetitive Loss Properties

Action Category: Mitigation - Risk Reduction

Action Type: Structure and Infrastructure Project

HMA Eligible Activity: Structure Elevation

Action Description: Elevate 23 flood-prone residential properties, especially Repetitive Loss and Severe Repetitive Loss properties.

Evaluating the Action

Hazard(s) Addressed: Flood, Hurricane and Tropical Storm, Storm Surge

Goals: 2, 3, 6

Risk Reduction: Several residential structures throughout the community are prone to flooding, with their main floor elevations

below current BFEs. Sea Level Rise and climate change will contribute to more frequent and severe flooding and

surge events

Technical: Technically feasible. Need planning and permitting.

Political: Neptune Township Committee, Shark River Hills Homeowners Association, OEM

Legal: While the municipality does not own the structures in questions, we fully support the homeowners in moving

forward.

Environmental: No environmental impacts are anticipated as a result of elevating the home.

Social: No particular social group in our community is likely to be disproportionately impacted by this project. This action

would serve to protect a neighborhood that was severely damaged by Sandy. It would not adversely affect them, it

would further protect them.

Administrative Capability: Township can administer action but will need cooperation from affected homeowners.

Local Champion: Affected homeowners and Neptune Township

Other Community Objectives: Project furthers the protection of critical infrastructure and local neighborhood by alleviate failure and sewer back

ups.

STAPLEE Evaluation: 12

Implementing the Action

Cost Estimate: \$57,500.00

Priority: High

Scale of Ease of Implementation: Medium

Responsible Party: Homeowners, Neptune Township Engineering Department, Neptune Township Administration

Local Planning Mechanism: Local building code and permits

Likely Funding Source(s): FEMA HMA

Timeline: 1 year

Action Status: Ongoing

Notes: Ongoing action; the Township deems this action necessary and is searching for potential funding.

Community Action Number: 37 12

Neptune, Township of

Describing the Action

Action Name: Construct a Living Shoreline along Seaview Island

Action Category: Mitigation - Continuity of Fuctional Use

Action Type: Natural Systems Protection

HMA Eligible Activity: Localized Flood Risk Reduction Projects

Action Description: Construct a living shoreline along the Seaview Island.

Evaluating the Action

Hazard(s) Addressed: Wave Action, Nor'easter, Hurricane and Tropical Storm, Storm Surge

Goals: 2, 3, 5, 6

Risk Reduction: Neptune Township is a coastal community with a substantial amount of land within the mapped flood and storm

surge hazard areas. Sea Level Rise and climate change will contribute to more frequent and severe flooding and surge events over a larger area. Climate change will contribute to more frequent and severe weather events. Seaview Island is surrounded completely by Shark River; a living shoreline will help absorb rising waters and provide

a natural buffer for the island.

Technical: Technically Feasible. Conceptual plan completed for grants

Political: Neptune Township, Neptune City, and Belmar support the living shorelines along portions of their boundaries.

Legal: Proposed properties for the living shoreline are owned by the Township.

Environmental: May require NJDEP permitting. ACOE permitting

Social: This action does not adversely affect any particular neighborhood, social group or organization. The project would be

completely on publicly-owned property. It would serve to further protect property and infrastructure.

Administrative Capability: Township can administer this action with the help from consultants.

Local Champion: Planning, Emergency Management, Homeowners Association, Governing Bodies, neighborhood groups in favor of

project.

Other Community Objectives: This action furthers environmental quality, furthers the use of open space preservation, and helps support fish

habitat.

STAPLEE Evaluation: N/A

Implementing the Action

Cost Estimate: \$3,000,000.00

Priority: Medium

Scale of Ease of Implementation: High

Responsible Party: Township Engineering, DPW

Local Planning Mechanism: Hazard Mitigation Plan

Likely Funding Source(s): FEMA HMA, The Nature Conservancy (TNC)

Timeline: 5 + years

Action Status: New

Notes:

Community Action Number: 37 13

Neptune, Township of

Describing the Action

Action Name: Purchase and Install Generators for Critical Infrastructure

Action Category: Maintenance/Response/Recovery

Action Type: Structure and Infrastructure Project

HMA Eligible Activity: Generators

Action Description: Generators for stormwater pumps and at the Township EOC center.

Evaluating the Action

Hazard(s) Addressed: All Hazards

Goals: 1, 2, 3, 7

Risk Reduction: Stormwater pumps and the EOC center need generators in order to keep functioning during a severe storm. If either

fail, human life and property will be at risk.

Technical: Technically feasible, area around building exists.

Political: No adverse political ramifications are expected.

Legal: No legal impediments anticipated.

Environmental: No adverse environmental impact anticipated, but may require construction permits.

Social: Does not adversely affect any particular social group. Perceived by the public to be a good thing because it supports

local services during emergencies.

Administrative Capability: Township has sufficient capacity and experience to administer this action.

Local Champion: EOC, OEM, Public Works

Other Community Objectives: Keeps Township critical facilities operational during an event.

STAPLEE Evaluation: N/A

Implementing the Action

Cost Estimate: \$100,000.00

Priority: Low

Scale of Ease of Implementation: Low

Responsible Party: Township

Local Planning Mechanism: Hazard Mitigation Plan

Likely Funding Source(s): FEMA HMA

Timeline: 2 years

Action Status: New

Notes: Shark River Municipal Marina Building was awarded a HMGP grant of \$83,113.00 for Generator Improvements

Community Action Number: 37 14

Neptune, Township of

Describing the Action

Action Name: De-snag and Desilt Alberta Lake

Action Category: Maintenance/Response/Recovery

Action Type: Structure and Infrastructure Project

HMA Eligible Activity: Miscellaneous/Other/NA

Action Description: Remove/desilt the lake.

Evaluating the Action

Hazard(s) Addressed: Flood, Nor'easter, Hurricane and Tropical Storm, Storm Surge

Goals: 2, 3, 5, 6

Risk Reduction: During Superstorm Sandy significant storm surge flooded areas near Alberta Lake. Both private homes and public

infrastructure were impacted. The removal of silt and sediment will enable the lake to hold more water.

Technical: Technically feasible. Need planning and permitting.

Political: Neptune Township Committee, OEM

Legal: No apparent legal issues; Township owns property.

Environmental: NJDEP and possibly Freehold Soil Conservation District may require permits.

Social: This action would serve to protect a neighborhood that is evacuated during large storm events. It would further

protect them and reduce evacuation costs and the displacement of residents.

Administrative Capability: Township can administer action but will need consultants for permitting and plans.

Local Champion: Neptune Township, Neptune Township Sewer Department, TNHA

Other Community Objectives: Project furthers the protection of critical infrastructure and local neighborhood by alleviate flooding and

evacuations. It also improves the ecosystem.

STAPLEE Evaluation: N/A

Implementing the Action

Cost Estimate: \$1,500,000.00

Priority: Medium

Scale of Ease of Implementation: Low

Responsible Party: Neptune Township Engineering Department; Neptune Township Committee

Local Planning Mechanism: Hazard Mitigation Plan

Likely Funding Source(s): Municipal budget

Timeline: 5 + years
Action Status: Ongoing

Notes: Ongoing 2015 action; the Township is still interested in this action and once funds are available, will implement. The

Alberta Basin was awarded HMGP funding (\$683,055)

Community Action Number: 37 15

Neptune, Township of

Describing the Action

Action Name: Reconstruct Deteriorating Bulkheads on S. Riverside Drive and Retrofit Stormwater Infrastructure

Action Category: Mitigation - Continuity of Fuctional Use
Action Type: Structure and Infrastructure Project

HMA Eligible Activity: Infrastructure Retrofit

Action Description: Reconstruct deteriorating bulkheads, extend drainage pipes, and retrofit storm drains with Tideflex valves.

Evaluating the Action

Hazard(s) Addressed: Flood, Nor'easter, Hurricane and Tropical Storm, Storm Surge

Goals: 2,3,5,6

Risk Reduction: During Superstorm Sandy significant storm surge flooded areas near the Shark River. Superstorm Sandy highlighted

gaps in the existing bulkhead system and its associated flood impacts. The areas that need bulkheading reconstruction are areas where there are no existing bulkheads, or the elevations are too low. Backflow of tidewaters into the drainage system at the outfalls creates flooding when the system is full of tidewater instead of

runoff.

Technical: Technically feasible. Need planning and permitting.

Political: Neptune Township Committee, Shark River Hills Homeowners Association, OEM.

Legal: No apparent legal issues; Township owns property.

Environmental: NJDEP, Army Corp of Engineers, and possibility the Freehold Soil Conservation District may require permits.

Social: This action would serve to protect a neighborhood that was severely damaged by Sandy. It would not adversely

affect them it would further protect them.

Administrative Capability: Township can administer action.

Local Champion: Neptune Township, Neptune Township DPW, HOA

Other Community Objectives: Project furthers the protection of critical infrastructure and local neighborhood.

STAPLEE Evaluation: N/A

Implementing the Action

Cost Estimate: \$2,500,000.00
Priority: Medium

Scale of Ease of Implementation: Medium

Responsible Party: Neptune Township Engineering Department, Neptune Township Committee

Local Planning Mechanism: Plans and specification for bid required

Likely Funding Source(s): FEMA HMA
Timeline: 5 + years

Action Status: Ongoing

Notes: Ongoing 2015 action; the Township is still interested in bulkhead reconstruction and will research potential funding

opportunities. 25 Neptune Blvd was awarded HMGP funding for Outfall Valve and Bulkhead Installation.

Community Action Number: 37 16

Neptune, Township of

Describing the Action

Retrofit Pump stations with Watertight Doors and/or Windows Action Name:

Mitigation - Risk Reduction **Action Category:**

Action Type: Structure and Infrastructure Project

HMA Eligible Activity: Non-structural Retrofitting of Existing Buildings and Facilities

Action Description: Retrofit existing pump stations in flood zones with watertight doors and/or windows.

Evaluating the Action

Hazard(s) Addressed: Flood, Nor'easter, Hurricane and Tropical Storm, Storm Surge

Goals: 3.7

Risk Reduction: Superstorm Sandy highlighted pump stations that are in need of water-tight doors. When water enters the pump

station, the controls and the pumps themselves get damaged or destroyed and service is interrupted.

Technical: Technically feasible. Need plans and local building permit.

Political: Neptune Township Sewer Department and Township Committee in support of project.

Properties where pump stations are located are owned by the Township of Neptune, no legal issue. Legal:

Environmental: No NJDEP permitting required.

Social: This action does not adversely affect any particular neighborhood, social group or organization. It would serve to

further protect property and infrastructure.

Administrative Capability: Township can administer action.

Local Champion: Neptune Township, Neptune Township Sewer Department

Other Community Objectives: Project furthers the protection of critical infrastructure and local neighborhood by alleviate failure and sewer

backups.

STAPLEE Evaluation: N/A

Implementing the Action

\$100,000.00 Cost Estimate: Priority: Medium

Scale of Ease of Implementation: Medium

Responsible Party: Neptune Township Engineering Department/Neptune Sewer Department

Local Planning Mechanism: **Local Building Code**

Likely Funding Source(s): **FEMA HMA** Timeline: 2 years **Action Status:** Ongoing

Notes: Ongoing 2015 action; designed with dry pit submergible pumps so that even if the building floods, the pump system

will still work. Electronics are elevated above the BFE and the building has been mitigated. This project is expensive. Additionally, the Township was awarded \$450k of FEMA Funding 406 Public Assistance funding for repairs to the

North Riverside Pump Station, North Island Pump Station, and the South Island Pump Station post-Sandy.

Community Action Number: 37 17

Neptune, Township of

Describing the Action

Action Name: De-snag and Desilt the Shark River Tributary, Jumping Brook, and Musquash Brook

Action Category: Maintenance/Response/Recovery

Action Type: Natural Systems Protection

HMA Eligible Activity: Floodplain and Stream Restoration

Action Description: Removal of dense overgrown vegetation, dead fallen trees, silt, and sediment from the Shark River Tributary,

Jumping Brook, and Musquash Brook.

Evaluating the Action

Hazard(s) Addressed: Flood, Hurricane and Tropical Storm, Storm Surge

Goals: 2, 3, 5, 6

Risk Reduction: Debris and siltation in Shark River Tributary, Jumping Brook, and Musquash Brook obstructs flood flows. Limited

capacity causes evacuations, rood closures, property damage. During Superstorm Sandy areas near the Shark River

were flooded. Both private homes and public infrastructure were severely impacted.

Technical: Technically feasible. Cooperation needed from NJDEP, adjacent property owners and adjoining municipalities.

Political: Neptune Township Committee would have to jointly work on this project with Neptune City, Wall, Belmar and NJDEP.

Legal: Legal issue is the ownership of the sections of the Shark River tributaries

Environmental: No adverse environmental effects because project involves no structural changes and should clean and repair the

watershed

Social: Proposed action will help to protect flood prone neighborhoods in Neptune Township, Neptune City, Wall, & Belmar

Administrative Capability: Township can administer with an outside consulting preparing plans and specifications for public bid of the

improvements by a contractor.

Local Champion: Neptune Township, Neptune City, Wall, Belmar, Friends of Belmar Harbor, Shark River Yacht Club, Homeowners

Associations

Other Community Objectives:

Provides not only additional capacity and flood protection but helps to reestablish the existing waterways, their natural habitat and its wildlife. Provide better cleansing of the river and improved stormwater management.

STAPLEE Evaluation: N/A

Implementing the Action

Cost Estimate: \$4,000,000.00

Priority: Low Scale of Ease of Implementation: Low

Responsible Party: Neptune Township, Neptune City, Wall, Belmar, and NJDEP

Local Planning Mechanism: Plans and specifications

Likely Funding Source(s): Municipal budget

Timeline: 5 + years
Action Status: Ongoing

Notes: Ongoing 2015 action; the Township is searching for funding.

Community Action Number: 37 18

Neptune, Township of

Describing the Action

Action Name: Create a Permanent Confined Disposal Facilities (CDF) and Structural Earthen Berm

Action Category: Maintenance/Response/Recovery

Action Type: Structure and Infrastructure Project

HMA Eligible Activity: Miscellaneous/Other/NA

Action Description: Identify and target properties that have the characteristics that can be used for a Confined Disposal Facility (CDF)

and construct an Earthen Berms out of materials and form a stable slope. Berm to be stabilized with seed.

Evaluating the Action

Hazard(s) Addressed: Flood, Hurricane and Tropical Storm, Storm Surge

Goals: 2, 3, 5, 6

Risk Reduction: Debris and siltation in Shark River obstruct flood flows. Limited capacity causes evacuations, road closures, property

damage. During Superstorm Sandy, areas near the Shark River were flooded. Both private homes and public

infrastructure were severely impacted.

Technical: Technically feasible. Township has property that could be utilized needs prelim. design.

Political: Neptune Township Committee, adjacent homeowners' associations.

Legal: Township owned property, CDF can be built.

Environmental: NJDEP permitting will be required.

Social: This action does not adversely affect any particular social group.

Administrative Capability: Township can administer and prepare CDF plan with consultant permitting help.

Local Champion: Neptune Township, Homeowners Association

Other Community Objectives: This project provides a permanent facility for dredging water bodies so continued maintenance dredging can take

place.

STAPLEE Evaluation: N/A

Implementing the Action

Cost Estimate: \$350,000.00

Priority: Low

Scale of Ease of Implementation: Medium

Responsible Party: Engineering and Planning

Local Planning Mechanism: Plans and specification

Likely Funding Source(s): Municipal budget

Timeline: 2 years

Action Status: Ongoing

Notes: Ongoing 2015 action; the Township still prioritizes this project and is searching for funding.

Community Action Number: 37 19 Neptune, Township of

Describing the Action

Action Name: Desilt and Dredge Shark River

Action Category: Maintenance/Response/Recovery
Action Type: Structure and Infrastructure Project

HMA Eligible Activity: Miscellaneous/Other/NA

Action Description: Dredge or pump siltation from entire Shark River Basin to Confined Disposal Facility (CDF).

Evaluating the Action

Hazard(s) Addressed: Flood, Hurricane and Tropical Storm, Storm Surge

Goals: 3, 5, 6

Risk Reduction: Debris and siltation in Shark River obstruct flood flows. Limited capacity causes evacuations, road closures, property

damage. During Superstorm Sandy, areas near the Shark River were flooded. Both private homes and public

infrastructure were severely impacted.

Technical: Technically feasible. Cooperation needed from NJDEP, ACOE and adjoining municipalities.

Political: Neptune Township Committee would have to jointly work on this project with Neptune City, Belmar and NJDEP and

IJDOT.

Legal: Legal issue is the ownership of the Shark River Basin.

Environmental: NJDEP, ACOE permitting required.

Social: Proposed action will help to protect flood prone neighborhoods.

Administrative Capability: State would have to administer in conjunction with Township. Would have to be a joint effort between Neptune,

Neptune City, Belmar, Wall, NJDEP and NJDOT.

Local Champion: Neptune Township, Neptune City, NJDOT, Belmar, Friends of Belmar Harbor, Shark River Yacht Club, Homeowners

Associations.

Other Community Objectives: Provides not only additional capacity and flood protection but helps to reestablish the marine environment through

better cleansing of the river and improved Tidal flow. Also alleviates safety issues associated with the siltation of the river with regards to the booting and recreational communities (i.e. paddle boarders, jet skiers, etc.) who are at risk

with no water and siltation of the river).

STAPLEE Evaluation: N/A

Implementing the Action

Cost Estimate: \$10,000,000.00

Priority: Medium

Scale of Ease of Implementation: Low

Responsible Party: Neptune Township, Neptune City, NJDEP, Wall, Belmar, NJDOT

Local Planning Mechanism: Plans and specifications

Likely Funding Source(s): Municipal budget

Timeline: 1 year

Action Status: Ongoing

Notes: The Township was awarded \$1,137,038.28 of FEMA Funding 406 Public Assistance to restore the Shark River

Municipal Piers & Docks back to their pre-disaster design, function, and capacity.

Community Action Number: 37 20

Neptune, Township of

Describing the Action

Action Name: Create Hazard Overlay Zones and Update ArcGIS Online

Action Category: Administrative

Action Type: Education and Awareness Programs

HMA Eligible Activity: Miscellaneous/Other/NA

Action Description: Work with GIS Consultant and in-house staff to overlay Special Flood Hazard Zones on Township Maps. Distribute as

handouts to residents at Neptune Day, at Township counters, and to Homeowners Associations in Special Flood Hazard Zones. Update ArcGIS online and publish on Township website to increase hazard awareness and evacuation

routes.

Evaluating the Action

Hazard(s) Addressed: Flood, Nor'easter, Hurricane and Tropical Storm, Storm Surge

Goals: 1, 2, 3, 4

Risk Reduction: Property owners and residents are not always aware of the zones that they live in, how they will be impacted by

storms, or where their evacuation route is located. A lack of understanding the risks from hazards and what to do in

an emergency can lead to a loss of life or property.

Technical: Technically feasible with in house engineering department. Need coordination with in house staff and GIS consultant.

Political: The project should have the support of the Governing body as its implementation would serve to aid the residents.

Legal: No apparent legal issue.

Environmental: No NJDEP permitting required.

Social: This action does not adversely affect any particular neighborhood, social group or organization. It would serve to

further protect property and infrastructure.

Administrative Capability: Township can administer action.

Local Champion: Neptune Township Committee; Neptune Township OEM; Neighborhood Groups, Engineering Department, and DPW

Other Community Objectives: Project furthers the protection of critical infrastructure and local neighborhood by furthering public education.

Project also serves to help us satisfy some of our annual NJDEP Stormwater Permitting requirement.

STAPLEE Evaluation: N/A

Implementing the Action

Cost Estimate: \$12,000.00

Priority: Low Scale of Ease of Implementation: Low

Responsible Party: Neptune Township Engineering Department/GIS Consultant

Local Planning Mechanism: Hazard Mitigation Plan

Likely Funding Source(s): Municipal budget

Timeline: 1 year
Action Status: Ongoing

Notes: Partially complete; haven't published information on the Township's website yet.

Community Action Number: 37 21

Neptune, Township of

Describing the Action

Action Name: Update ArcGIS Online

Action Category: Administrative

Action Type: Education and Awareness Programs

HMA Eligible Activity: Miscellaneous/Other

Action Description: Update ArcGIS online and publish on Township website to increase hazard awareness and evacuation routes.

Evaluating the Action

Hazard(s) Addressed: Flood, Hurricane and Tropical Storm, Storm Surge

Goals: 1, 2, 3, 4

Risk Reduction: Property owners and residents are not always aware of the zones that they live in, how they will be impacted by

storms, or where their evacuation route is located. A lack of understanding the risks from hazards and what to do in

an emergency can lead to a loss of life or property.

Technical: Technically feasible. Need coordination with in house staff and GIS consultant.

Political: Neptune Township Committee

Legal: No apparent legal issues.

Environmental: No NJDEP permitting required.

Social: This action does not adversely affect any particular neighborhood, social group or organization. It would serve to

further protect property and infrastructure.

Administrative Capability: Township can administer action

Local Champion: Neptune Township Committee, Neptune Township OEM, Neptune Township Department of Engineering

Other Community Objectives: Project furthers the protection of critical infrastructure and local neighborhood by furthering public education.

STAPLEE Evaluation: N/A

Implementing the Action

Cost Estimate: \$2,000.00
Priority: High

Scale of Ease of Implementation:

Responsible Party: Neptune Township Engineering Department

Local Planning Mechanism: Neptune Township Committee, Neptune Township Engineering Department

Likely Funding Source(s): FEMA HMA
Timeline: 1 year
Action Status: Withdrawn

Notes: Combine with Action 37_20

Community Action Number: 37 22

Neptune, Township of

Describing the Action

Action Name: Purchase Stormwater Pumps and Appurtenances

Action Category: Maintenance/Response/Recovery

Action Type: Structure and Infrastructure Project

HMA Eligible Activity: Miscellaneous/Other/NA

Action Description: Purchase stormwater pumps and appurtenances to reduce flood risk in the special flood hazard area.

Evaluating the Action

Hazard(s) Addressed: Flood, Nor'easter, Hurricane and Tropical Storm, Storm Surge

Goals: 1,2,4,5,6

Risk Reduction:

Technical: Technically feasible with in house engineering department and DPW. Need quotes for pumps, hoses, and

deployment materials.

Political: The project should have the support of the Governing body as its implementation would serve to aid the residents.

Legal: No apparent legal issues

Environmental: No NJDEP permitting required

Social: This action does not adversely affect any particular neighborhood, social group or organization. It would serve to

further protect property and infrastructure.

Administrative Capability: Township can administer action

Local Champion: Neptune Township Committee; OEM, Neighborhood Groups, Engineering Department, and DPW

Other Community Objectives: Project furthers the protection of critical infrastructure and local neighborhood by mitigating flooding. Keeps roads

open and minimizes debris.

STAPLEE Evaluation: N/A

Implementing the Action

Cost Estimate: \$100,000.00

Priority: Low Scale of Ease of Implementation: Low

Responsible Party: Neptune Township Engineering Department, DPW

Local Planning Mechanism: Hazard Mitigation Plan

Likely Funding Source(s): Municipal budget

Timeline: 1 year
Action Status: New

Notes:

Name: Leanne R. Hoffmann Title: Director of Engineering & Planning

Jurisdiction: Neptune Township Organization:

Local Mitigation Capabilities are existing authorities, policies, programs, and resources that reduce hazard impacts or that could be used to implement hazard mitigation activities. Please complete the tables and questions in the worksheet as completely as possible.

Planning & Regulatory

Planning and Regulatory Capabilities are the plans, policies, codes, and ordinances that prevent and reduce the impacts of hazards. Please indicate which of the following your jurisdiction currently has in place.

piace.		
Plan	Yes/No	 What is the date/year of the plan? Does the plan address hazards? Does the plan identify projects to include in the mitigation strategy? Can the plan be used to implement mitigation actions?
Comprehensive/Master Plan	Yes	1. 2011
Capital Improvements Plan	Yes	
Economic Development Plan	Yes	1. An element of the 2011 Master Plan
Local Emergency Operations Plan	Yes	
Continuity of Operations Plan		
Post-Disaster Recovery Plan	No	
Transportation Plan	Yes	1. An element of the 2011 Master Plan
Stormwater Management Plan	Yes	1. 2009
Community Wildfire Protection Plan	No	



Other special plans (e.g., brownfields redevelopment, disaster recovery, coastal zone management, climate change adaptation)	Yes	Getting to Resilience (2016) Strategic Recovery Planning Report (2014)
Building Code, Permitting, and Inspections	Yes/No	Are codes adequately enforced?
Building Code	Yes	Version/Year:
Building Code Effectiveness Grading Schedule (BCEGS) Score		Score:
Fire Department ISO rating		Rating:
Site Plan Review Requirements	Yes	1. 2013
Land Use Planning and Ordinances	Yes/No	Is the ordinance an effective measure for reducing hazard impacts? Is the ordinance adequately administered and enforced?
Zoning Ordinance	Yes	
Subdivision Ordinance	Yes	
Floodplain Ordinance	Yes	
Natural hazard ordinance (stormwater, steep slope, wildfire)	Yes	Steep slope ordinance
Flood Insurance Rate Maps		
Acquisition of Land for Open Space and Public Recreation Uses		
Post-Disaster Recovery Ordinance	No	
Real Estate Disclose Ordinance	No	



Other (ie. Special Purposes Ordinance)	Yes	Special Purposes Ordinance and Growth Management Ordinance				
How can the above capabilities be expanded and improved to reduce risk?						

Administrative & Technical

Identify whether your community has the following administrative and technical capabilities. These include staff and their skills and tools that can be used for mitigation planning and to implement specific mitigation actions. For smaller jurisdictions without local staff resources, if there are public resources at the next higher-level government that can provide technical assistance, indicate so in your comments.

Administration	Yes/No	Describe capability
Administration	103/110	Is coordination effective?
Planning Commission		
Mitigation Planning Committee		
Maintenance Programs to Reduce Risk (e.g., tree trimming, clearing drainage systems)	Yes	Shade Tree Commission
Mutual Aid Agreements		
Staff	Yes/No FT/PT	Is the staff full time or part time? Is staffing adequate to enforce regulations? Is the staff trained on hazards and mitigation? Is coordination between agencies and staff effective?
Chief Building Official		
Floodplain Administrator	Yes	
Emergency Manager	Yes	
Community Planner	Yes	

Civil Engineer	Yes					
Surveyor	Yes					
GIS Coordinator	Yes					
Scientists familiar with the hazards of the community	Yes					
Other						
Technical	Yes/No	Describe capability Has capability been used to access/mitigate risk in the past?				
Warning Systems/Services (Reverse 911, outdoor warning signals)						
Hazard Data and Information						
Grant Writing	Yes					
Hazus Analysis	Yes					
Other						
How can the above capabilities be	How can the above capabilities be expanded and improved to reduce risk?					



Financial

Identify whether your jurisdiction has access to or is eligible to use the following funding resources for hazard mitigation.

Funding Resource	Access / Eligibility (Yes/No)	Has the funding resource been used in the past and for what type of activities? Could the resource be used to fund future mitigation actions?				
Capital Improvements Project Funding	Yes					
Authority to Levy Taxes for Specific Purposes	Yes					
Fees for Water, Sewer, Gas, or Electric Services	Yes					
Impact Fees for New Development	Yes					
Stormwater Utility Fee						
Incur Debt Through Private Activities	Yes					
Community Development Block Grant	Yes					
Other Federal Funding Programs	No					
State Funding Programs						
Other (e.g., withhold spending in hazard-prone areas)	No	Incur Debt through General Obligation and Incur Debt through Special Tax and Revenue Bonds				
How can these capabilities be expanded and improved to reduce risk?						

Education and Outreach

Identify education and outreach programs and methods already in place that could be used to implement mitigation activities and communicate hazard-related information.

Program/Organization	Yes/No	Describe program/organization and how it relates to disaster resilience and mitigation.
Trogramy organization	103/110	Could the program/organization help implement future mitigation activities?
Local Citizen Groups or Non- Profit Organizations Focused on Environmental Protection, Emergency Preparedness, Access and Functional Needs Populations, etc.		
Ongoing Public Education or Information Programs (e.g., responsible water use, fire safety, household preparedness, environmental education)		
Natural Disaster or Safety Related School Programs		
StormReady Certification		
Firewise Communities Certification		
Public-Private Partnership Initiatives Addressing Disaster Related Issues		
Other		
How can these capabilities be expa	anded and i	mproved to reduce risk?
Working towards a new classification	on in the CR	S Program



Parcel Classification

Source: 2014 Esri; Monmouth County; NJOIT-OGIS; NJGIN MODIV Parcel, FEMA

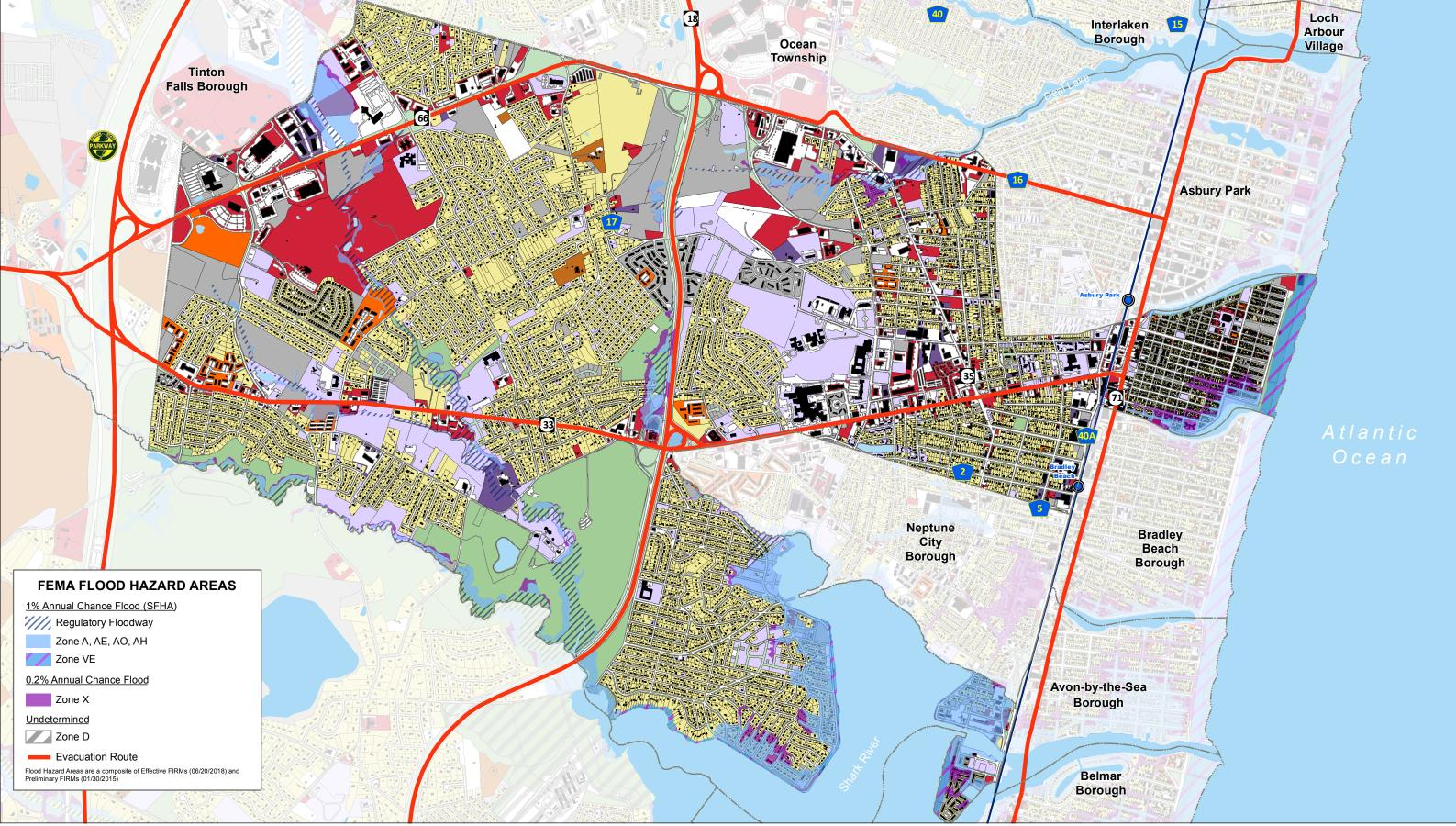
1,000 2,000

Projection: New Jersey State Plane, NAD 1983









Parcel Classification

Vacant

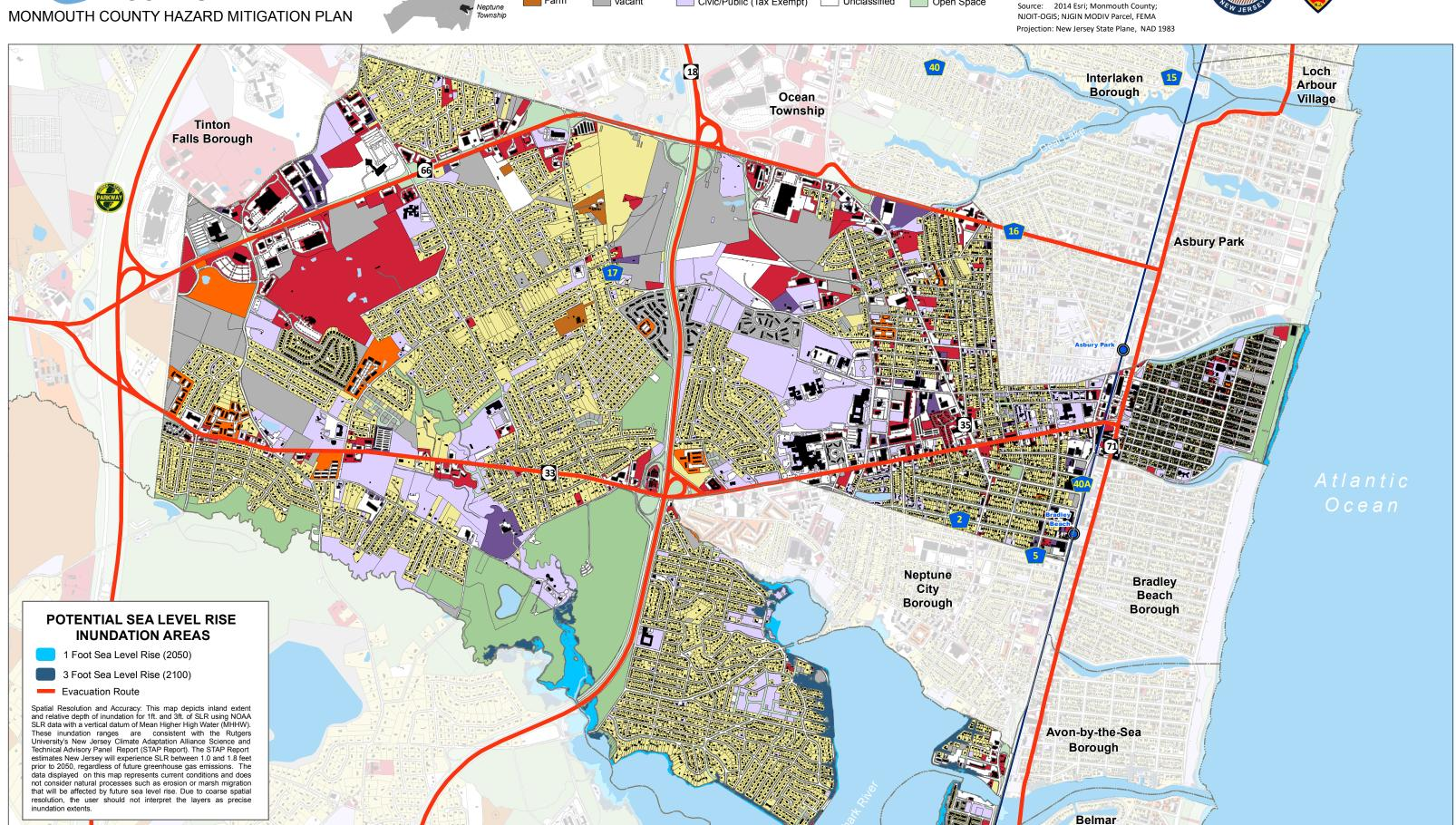
Apartment Residential (four families or less) Civic/Public (Tax Exempt) Unclassified

1,000 2,000 Open Space

Borough









Monmouth County Multi-Jurisdictional Hazard Mitigation Plan Update







MEETING NOTES

Topic: Neptune City- Monmouth County HMP Meeting

Date: May 6, 2019

Time: 1:00 PM- 2:00 PM

Location: Neptune City Borough Hall 106 W Sylvania Ave.

Attendees:

Mark	Balzarano	DPW Director
Joe	Barris	Assistant Director, Planning
Michael	Bascom	OEM Coordinator
Kyle	Bascom	PIO
Randy	Bishop	Director
John	Bleck	Assistant Super
Steve	Colombo	Operations Director
Michael	DiLeo	Deputy Coordinator
Bill	Doolittle	Construction Official
Ed	Finley	Harbor Master
Vito	Gadaleta	BA/Cert. Coordinator
Leanne	Hoffman	Director of Engineering & Planning
Joseph	Maro	Director of Operations
Michael	McGhee	Captain of Police
Michael	Oppegaard	Coordinator
Steph	Oppegaard	Human Resources
Sharon	Rowe	OEM Security
Douglas	Rowen	Fire Official
Stephen	Vetrand	Medical Director
Mike	Zagory	Security/Safety
Brittany	Ashman	MB Planner
Michael	Yaffe	MB Planner
Craig	Wenger	MB Project Manager

Drafted by: Paige Kaspar



Monmouth County Multi-Jurisdictional Hazard Mitigation Plan Update







Introductions (Michael):

- What is Hazard Mitigation?
- Matching actions with Goals
- New Hazards
- HMP Pamphlet
- Funding

2015 Mitigation Actions:

- Community Action 37_01 Living Shoreline Ongoing
 - \circ 1st phase is complete \rightarrow the design phase is complete
- Community Action 37 02 Floodproofing Pump Station Doors Ongoing
 - Designed with dry pit submergible pumps → even if the building floods the pump system will still work
 - Electronics elevated above the floodplain
 - Flood of the building has been mitigated
 - o Expensive
- Community Action 37_03 Bulkheading of S. Riverside Drive Ongoing
 - Would rather do a Living Shoreline in marine area
- Community Action 37_04 Bulkheading Berm around local Lake Alberta, Fletcher Lake, and Wesley Lake Ongoing
 - Separate out the lakes J
 - Structural lakes
 - Living shorelines
 - Will be three separate priorities
- Community Action 37_05 Acquisition of Flood Prone Properties Ongoing
 - Green Acres for funding and Monmouth County Funding → closed by end of May 2019
- Community Action 37_06 Creation of a Permanent Confined Disposal Facilities (CDF) -Structural Earthen Berm Ongoing
- Community Action 37_07 Establish AM Radio station install warning system and flood gauges
 Ongoing
- Community Action 37_08 Removal of silt and sediment from the Shark River Basin Ongoing
 - Medium priority
- Community Action 37_09 Desnagging/Desilting of Shark River Tributary, Jumping Brook, and Musquosh Brook Ongoing
- Community Action 37_10 Elevation of Floodprone Properties Ongoing
 - Allow funds to go back to property owners
 - Rescind access
 - Property owners to select contractor
 - Acquisitions
- Community Action 37 10 Generator at North Island Pump Station Complete
- Community Action 37_11 Preparation of Hazard Overlay Zones Partially complete
 - Not rolled out on public website
- Community Action 37 12 Updating online GIS on Township's website Ongoing



Monmouth County Multi-Jurisdictional Hazard Mitigation Plan Update








Hazard overlay

2020 Mitigation Actions (NEW):

- Living Shoreline along Seaview
- Generators for Emergency OEM
- Generators for stormwater pumps
- Microgrid BPU supports critical facilities
- Largest hospital in County is in Neptune Twp
 - o Points of distribution
- Stormwater into sewer service park flows
- Target hardening
 - o Schools
 - Municipal buildings
 - o Surveillance equipment
 - Barriers
 - Bullet proof glass
 - Access control
 - o Facilities for school → access controls/visitor management
 - CCTV
 - o Ballard's where there are high volumes of people → events
 - Window film on entrance
 - Surveillance footprints on the ground
 - Parking lot
 - Schools identified as being the most vulnerable
 - Special needs and low functioning students
 - Socially vulnerable

Repetitive Loss Properties:

- There are struggles in the Ocean Grove historic district
 - o Small lots, 30x60 ft
 - Close proximity to other homes
 - Negates the historic value
- Rules elevating home before or after ICC money
- Spike in fraud insurance
- Paid by insurance is the biggest battle









Meeting: Neptune Township

Date: May 6, 2019

opp-	B BA	SP Ro	SC Cofe	42 2W	57 Fn	UG CAR	5V Vct	20 20	ng VAL	Initial Last Name
oppresaul	BASCOM	The contract of the contract o	Sonto	ZAGORY	A. C.	MEALETA	Vetra-e	MEJGER	VAFFE	me
michael	Michael		Steve	MIKE	2	V176	Stephen	CRAIG	Michael	First Name
mc own coord	DEM Cooks.		operations Pirector	SECULIVISMEN	Herbur Master	HA CERT COOD NEPTURE DEM NEPTURETEUNSM	Medical Director	Project MANAGER	Flanuer	Title
mov manth could		OTOSU	O.G.C.M.A.	SCHOOL NIGHT	Newbre	NEPTURE DEM	Night Ems/OFA	Michael Baker	Michael Baker	Organization
mouth court moppepard @ mosons-out	MBascome reptinetownship-as	SPOUR DO PRINCE LANGER OF	O.G.C.M. A. Steve P. Oceandrave. O.G.	SCHOOL NIGHLIC MS ZACUND CHARL, COP	REFUNE township.org	VGARALETA @ NEPTUNETOUNSHIP.ORG	SJVBUChetnal. co-	ewerger Courseker with com	michael. Yaffe & marker with com	Email Address







3		
99		
tin		
9:		
>		
_		
0		
Ò		
士		
7		
9		
10		
,		
=		
>'		
O		
2		
		453
	ı	
	į	
		è
D		

Date:

Initial Kowen **Last Name** NeGhes BALLALAND Blech Claffe & でなが Michael Dowlas J OSEPH MARIC First Name Vohn Distal Fre dans DPW Durestie Construction office Code Dr. Eng. Ylanning Engineening Asol Supper CAPTAIN OF POLICE Smothagado DIRECTOR OF Organization Townstin TNSA 4) of Low Co てまり NIPA MBALLALANO (Neptuclaenski) one managheed neptonepolice. ora boodittle Onefrant wiship org ml. Leo preptunctownship, org John Dilear D TUSA - IT, ORG Inotheramic reprotectations in Sab Justinag my down son des drowell encotunting districtly ory **Email Address** JOPP TNHA.ORG

Bascon

Kyle

MAPD

Khascom @ mphiepolice.ors



Meeting: Allenhorst Basough

Date: May 2, 2019



Marians Michael Physianer Mon. Cty CEM monglernon emcsony. org							Initial
Title Thurses res The. Ensweer List I we The. Advantstrater Allenhust Barryn Pollia Chief Allenhust Deputy Coordinator Mon. Cty CEM		N'Elewnon				YASSE	Last Name
organization Mon. Cty CEM Mon. Cty CEM		Michael	Michael	Donna	U_Hhrew	Michael	First Name
organization Mon. Cty CEM Mon. Cty CEM		Deputy Coordinator	Police Chief	strater	TNEWS	Physics	Title
Murkiano Elean sara Machinedu Dallahurs mochnedu Dallahurs mochnedu Dallahurs		Mon. Cty OEM	Allenhurst	Allenhurst Barren	LJA INC	no Fall	Organization
ter with the same of the same		So. Tues ou o would be the	mschneider Oallenhurstnj	olcampagna@allehurstni.od	Muchano Cleansankian con	micrael. Yathe @ marker with	Email Address

Meeting: Neptude (









							Initial
			Shatai	Russe 11	Mitcheu	Viffe	Last Name
			May	BRYAN	Keith	Michael	First Name
		(Enjinoar	Administrator	Pacaperal Obunder + Cooperative NCPD/NCOEM	Physics	Title
			LSA Inc.	Nepture City	NCPD/NCOEM	ISM	Organization
			Mattantake Accom	brussen @ Nepture C. + Ni, Com	KM,7cHeclesnepruserapolice, org.	Michael Yalte Crisckeriot	Email Address

3









Meeting: Wall Twp. HMP Mtg

Date: 05-15-19

Initial	Last Name	First Name	Title	Organization	Email Address
	Ash mab	Bntang	AB Planher	MB	
	Kasper	Paige	A Planner	SW	
	LENTINI	DSEPH	of Podic works WAIL Township	WAIL Township	Wenting Township of wall com
B	Brown	Rev	CHIEF OF DEM	wall Two	Klorown@wallpolice.org
F	Corpino	Grea	Captom	wall Tup	of carpuse wallpolice of
M	Horden	Michael	SEN DC	wall two	munder Bually stice on
	Grandich	Jack	592 / 5m MA	Wall tup	la randich Bud Dicersa
	New S/17	Seore	Dro. Missor Wall	Wall Two	snews in a temporal some of its like in the
	BARIT	0 8		mers -	JE. BARWE CU. CONCURT.