

3.0 PLANNING PROCESS

3.1 PROCESS AND PARTICIPATION SUMMARY

The Monmouth County HMP update includes a robust planning process and participation strategy. The project is led by the Monmouth County Office of Emergence Management (OEM) which is part of the Monmouth County Sheriff's Office. The HMP Project Manager is the Monmouth County Emergency Management Coordinator, Michael Oppegaard. Monmouth County OEM selected Michael Baker International, Inc. (Baker) to support the development of the Monmouth County HMP.

The Monmouth County HMP is built on a similar outreach strategy as the 2015 plan, however with this update, The Project Team individually met with each of the 53 municipalities in Monmouth County, in addition to Monmouth County OEM, Monmouth County Division of Planning, Monmouth County Department of Engineering Public Works and Engineering, and Monmouth County Park System. This strategy gave Monmouth County the unique opportunity to have a roundtable discussion with local officials and/or the public. The Monmouth County HMP followed FEMA's HMP process by following their four core steps in completing a HMP update.

Table 3.1 - 1 Monmouth County HMP Process

	EMA's Four Core Planning Steps	Monmouth County HMP Action
1.	Organize the Planning Process and Resources	Created an online project website for public input, meeting notices, general information on hazard mitigation, and links to additional resources.
2.	Assess Risks and Capabilities	Provided risk estimates based on Hazus-MH, which was based on an updated critical facility data layer and reviewed local capabilities at the municipal meetings.
3.	Develop a Mitigation Strategy	Developed Mitigation Action Worksheets, which document each jurisdiction's analysis of actions considered to reduce the impacts of hazards identified in the risk assessment.
4.	Adopt and Implement the Plan	After receiving formal approval from both NJOEM and FEMA, the County will adopt this plan and each of the 53 municipalities will formally adopt a resolution approving the finalized Monmouth County HMP update.

This plan update was completed through a combination of research and municipal, stakeholder, and public participation. The Project Team researched existing local plans, reports, projects, and ordinances in addition to acquiring data from the County, New Jersey Geographic Information Network (NJGIN), Centers for Disease Control and Prevention (CDC), New Jersey Department of Environmental Protection (NJDEP), and FEMA to write the Monmouth County HMP. The Project Team spent May 2019 through July 2019 conducting municipal meetings with each town, extending public participation until the delivery of the final draft Monmouth County HMP to the County.

Plan participation began with the Steering Committee kick-off meeting in December 2018 and concluded when the final plan was submitted to FEMA. In addition to meeting with the County throughout the planning process, the Project Team spent April 2019 – July 2019 conducting local

meetings with each municipality in Monmouth County. The following highlights describes the steps the County took to include municipal, stakeholder, and public participation throughout the planning process:

- Regional stakeholder planning process: The Steering Committee Kick-off meeting in December 2018 included participation from a variety of regional stakeholders, such as New Jersey Transportation Planning Authority (NJTPA), NJ Sea Grant Consortium, Jacques Cousteau National Estuarine Research Reserve, nearby universities, and utility authorities. The meeting gathered input from regional stakeholders to develop the plan goals, hazards to profile, risk and vulnerability assessment, mitigation strategy, and plan maintenance. As the HMP went through the plan review process and the County revised the plan and stakeholders were notified by the regional and local e-mail participant contact list to review the plan and provide comments. The County accepted stakeholder comments throughout the entire planning process, only ending the comment period when the plan was sent to FEMA for final review. All comments by the regional stakeholders were incorporated into the plan, although only local comments as part of this plan update.
- Municipal planning process: based on the preference of each municipality, the general public, local officials, regional stakeholders, municipal utility authorities, educational institutions, and adjacent counties were invited to attend local meetings. All 53 municipalities in Monmouth County participated in this HMP update, thus achieving 100 percent participation.
- Public planning process: the website was created at the beginning of the process and remained active until final plan adoption. The website was created as a tool to communicate with the public and stakeholders the status of the plan update, information on the plan, and to provide a platform for public review and comment on the draft plan (see Figure 3.1-1 HMP Website and Figure 3.1-2 HMP Website Public Comment Section). The County expanded their public outreach by publicly posting the plan on multiple websites, including the County Division of Planning website and the hazard mitigation website (see Figure 3.1-3 County Website Post for Public Review). Although the County conducted extensive outreach, a majority of the comments came from Monmouth municipalities, with one comment from the public-at-large, which is in the Appendix G. Public Comments.

After receiving formal approval from both NJOEM and FEMA, each jurisdiction formally adopts a resolution approving the finalized Monmouth County HMP update, documenting their commitment to strive to implement the actions and projects identified in the mitigation strategy to reduce or eliminate long-term risk from natural hazards and disasters in their community.



Figure 3.1 - 1 HMP Website



Figure 3.1 - 2 HMP Website Public Comment Section

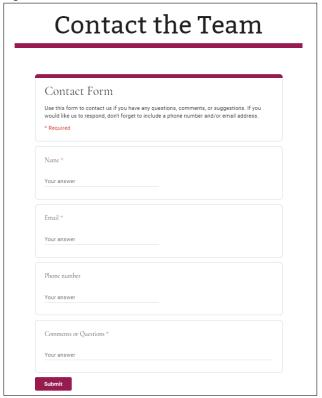



Figure 3.1 - 3 County Website Post for Public Review



The Monmouth County Division of Planning is assisting the Office of Emergency Management in updating the 2015. Federal Emergency Management Agency (FEMA) Approved Multi-Jurisdictional Hazard Mitigation Plan (HMP) for Monmouth County. A five-year update to the HMP is required by state and federal agencies in order for communities in Monmouth County to be eligible for certain types of state and federal mitigation and disaster assistance funding. The term "Hazard Mitigation" describes actions that can help reduce or eliminate long-term risks caused by hazards or disaster. The HMP process includes identifying local risks and vulnerabilities associated with disasters and developing long-term strategies for protecting people and property from future hazard events.

Engaging as many voices from the community as possible is important to the success of the HMP update. Therefore, we welcome public review and comment of the draft HMP which is posted on the project website which can be reached at www.mocohmp.com.or by clicking on the draft plan cover image. On the HMP project page, the tab labeled "Plans and Documents" has a link to the draft plan. In addition to the draft plan, the project website houses

The HMP will be available for review and comment until May 29, 2020. Comments or questions should be sent to MCHMP@bakerintl.com

3.2 THE PLANNING TEAM

information and resources on hazard mitigation.

Monmouth County formed a Steering Committee prior to the start of the 2018-2020 planning process to guide the HMP development. The Steering Committee was active in releasing a Request for Proposal for the HMP update and reviewing, interviewing, and selecting a contractor for the project. Once the Steering Committee selected Michael Baker, Project Manager Craig Wenger with Baker, joined the Committee.

The Steering Committee met on December 3rd, 2018 and developed a well-diversified list of potential HMP stakeholders, which included municipal officials, Monmouth County government representatives, State, and Federal partners, adjacent county representative, universities, and other stakeholder organizations. At this meeting, the Steering Committee was instructed to review previous goals and revise them for this plan update, which is described in Section 6.2.2. The Committee was also instructed to capture changes in the County since 2015 through a hazard identification worksheet, which is new to the hazard mitigation planning process. The hazard mitigation identification worksheets assisted the



County in reorganizing and restructuring the profiled hazards in the Risk Assessment. The hazard identification worksheet is described in more detail in Section 4.1.1.

Steering Committee

- Mary Ameen, North Jersey Transportation Planning Authority
- Claire Antonucci, NJ Sea Grant Consortium
- Lisa Auermuller, Jacques Cousteau National Estuarine Research Reserve
- Joe Barris, Monmouth County Division of Planning
- Laura Connolly, NJOEM Mitigation
- Robert Dawson, Monmouth County Undersheriff
- Dennis Dayback, T&M Associates
- Bill Doolittle, Monmouth County Building Code Officials
- Inkyung Englehart, Monmouth County DPW&E
- Joe Ettore, Monmouth County Engineer
- Alain Fortier, Monmouth County Health Department, Hazmat
- Shaun Golden, Monmouth County Sheriff
- Thomas Harrington, Monmouth University-Urban Coast Institute
- Tim Hearne, United Way of Monmouth & Ocean
- Dave Henry, Monmouth County Regional Health Commission
- Bryan Hrycyk, Township of Middletown Municipal Sewerage Authority
- Adam Hubeny, Atlantic Highlands OEM-Bayshore
- Patrick Impreveduto, Monmouth County Freeholder
- David Krady, Monmouth County Planning Board
- Ryan Krause, South Monmouth Regional Sewerage Authority
- Tony MacDonald, Monmouth University-Urban Coast Institute
- Holly McGovern, New Jersey Natural Gas
- Chris Merkel, Monmouth County Health Dept
- Teri O'Connor, Monmouth County Administrator
- Michael Oppegaard, Monmouth County Emergency Management
- Geoff Perselay, Monmouth County Administration/Solid Waste
- Ray Piccolini, Freehold OEM-West
- Sharon Rafter, Monmouth County Community Development
- Edward Sampson, Monmouth County Planning Board
- Charles Shirley, Long Branch OEM-Mid
- Andrew Spears, Monmouth County Park System
- Kiernan Tintle, First Energy Corp/JCP&L
- John Tobia, Monmouth County DPW&E
- Chris Tucker, Manasquan OEM-South
- Benjamin Waldron, Monmouth Ocean Development Council
- James Watt, NJDEP
- Brian Weir, New Jersey American Water
- Craig Wenger, Michael Baker International
- Donald Willis, Monmouth Ocean Regional Realtors
- Allison Wilson, Jersey Shore Chamber of Commerce
- Ines Zimmerman, Freehold Soil Conservation District Manager

3.3 MEETINGS AND DOCUMENTATION

Meetings were held to gather input into the Monmouth County HMP, guide the planning process, and to leverage Federal and State resources. Meetings were planned to maximize the time of participants. Municipal and public participation meetings were provided at the beginning of the process to provide input on hazard identification and mitigation selection and at the end of the process to review and provide comments on the draft plan. Invitations, agendas, presentations, sign-in sheets, and minutes for these meetings are included in Appendix V.I – Jurisdictions. The following list provides a summary of the 2018-2019 HMP planning process:

- December 3, 2018 Steering Committee: described above in Section 3.2 The Planning Team above.
- February 20, 2019 Monmouth County Municipal OEM Coordinator Kick-Off Meeting: This meeting was targeted for municipal officials. Though some additional stakeholders were invited from universities, organizations and adjacent counties. The meeting provided a brief overview of hazard mitigation planning and focused on reviewing and prioritizing hazards to be included and profiled in the HMP. The meeting also provided an overview of the project schedule and how to provide input into the planning process.
- July 25, 2019 Monmouth County meeting with OEM, Engineering Department and Planning Department: Reviewed local mitigation actions; regional mitigation actions and plans; and updates to the County's mitigation actions
- February 14, 2020 Monmouth County meeting with Planning Division: Reviewed County comments on final draft plan.







Municipal Meetings

The remaining meetings were individual meetings with each municipality. Emails were sent to the Mayor, Administrator, and OEM Coordinator for all 53 municipalities inviting them to meet with the Project Team at a regularly scheduled public meeting and/or a roundtable discussion with municipal officials, the public, and/or stakeholders. The invitational e-mail encouraged municipalities to invite council members, administration, engineers, floodplain administrators, zoning officers, fiscal CFOs, planning commission members, the fire department, the police department, building officials, GIS specialists, the public works department, or other municipal representatives to attend the meetings. This method was used so that each municipality could determine which representatives they would like to participate in the HMP planning process. This process followed typical County and municipal protocol



The typical format of the municipal meetings included an introduction to the HMP process, funding opportunities to implement hazard mitigation projects, and a thorough discussion on the status of the 2015 mitigation actions (ongoing, completed, or withdrawn) and new mitigation actions to add to this plan update. The Project Team also reviewed municipal capabilities, critical facilities, and the status of each town's Repetitive Loss and Severe Repetitive Loss properties, if applicable. The following list below captures the date of each municipal meeting. Material from all meetings is organized in Appendix Volume I - Jurisdiction of this report.

April 22, 2019, Keyport Borough

We Make a Difference.

Michael Baker International.

May 1, 2019, Bradley Beach Borough

May 1, 2019, Highlands Borough

May 2, 2019, Allenhurst Borough

May 6, 2019, Neptune City Borough

May 6, 2019, Neptune Township

May 7, 2019, Farmingdale Borough

May 8, 2019, Manasquan Borough

May 8, 2019, Howell Township

May 9, 2019, Brielle Borough

May 9, 2019, Oceanport Borough

May 13, 2019, Fair Haven Borough

May 13, 2019, Red Bank Borough

May 14, 2019, Allentown Borough

May 15, 2019, Wall Township

May 20, 2019, Eatontown Borough

May 22, 2019, Atlantic Highlands Borough

May 23, 2019, Freehold Township

May 29, 2019, Long Branch City

May 30, 2019, Rumson Borough

June 6, 2019, Avon-by-the-Sea Borough

June 6, 2019, Marlboro Township

June 11, 2019, Colts Neck Township

June 11, 2019, Tinton Falls Borough

June 12, 2019, Belmar Borough

June 12, 2019, Lake Como Borough

June 12, 2019, Deal Borough

June 12, 2019, Loch Arbour Village

June 12, 2019, Interlaken Borough

June 13, 2019, Middletown Township

June 13, 2019, Union Beach Borough

June 17, 2019, Township of Upper Freehold

June 18, 2019, Township of Manalapan

June 18, 2019, Ocean Township

June 18, 2019, Shrewsbury Borough

June 19, 2019, Freehold Borough

June 19, 2019, Millstone Township

June 19, 2019, Roosevelt Borough

June 20, 2019, Asbury Park City

June 20, 2019, Keansburg Borough

June 24, 2019, Shrewsbury Township

June 24, 2019, Spring Lake Borough

June 25, 2019, Monmouth Beach Borough

June 26, 2019, Sea Girt Borough

June 26, 2019, Spring Lake Heights Borough

June 27, 2019, Hazlet Township

June 27, 2019, Sea Bright Borough

July 2, 2019, Little Silver Borough

July 2, 2019, Matawan Borough

July 2, 2019, West Long Branch Borough

July 9, 2019, Englishtown Borough

July 9, 2019, Holmdel Township

July 10, 2019, Aberdeen Township

July 25, 2019, Monmouth County

February 14, 2020, Monmouth County

Draft Plan Review:

- The Draft HMP was submitted to the County and its 53 municipalities in September 2019 before posting the draft plan on the project website with a press release to the public, major employers, adjacent counties, and regional stakeholders for their review and comments.
- As part of the Quarterly Monmouth County CRS Users Group meetings, Monmouth County hosted a regional meeting with adjacent counties in July 2019. During this meeting, the County updated the attendees of the Monmouth County HMP update and provided a chance for their feedback.

3.4 PUBLIC & STAKEHOLDER PARTICIPATION

As described in **3.1 Process and Participation Summary**, planning participation began with a diverse Steering Committee meeting in December 2018, and concluded at the time of final plan submission to FEMA. The public project website, which was created at the beginning of the planning process, was a helpful tool in encouraging public and stakeholder participation. The website explained the HMP process, housed the draft plan, and encouraged participation in the plan development through posting comments to the Project Team. All the meeting documents created for the municipal meetings were also posted on the website to increase public awareness of the hazard mitigation planning process and potential funding sources.

In addition to the project website, the County posted the draft HMP on the Planning Division's website and the hazard mitigation website with a link to the project website, directing the public to review the draft plan and send their comments to the Project Team. The County also released the plan through the regional stakeholder and local participant contact list and delayed submitting the plan to FEMA for over two months in order to gain stakeholder feedback after major revisions were made based on NJOEM's plan review. Although the County conducted extensive outreach, a majority of the comments came from Monmouth municipalities, with one comment from the public-at-large, which is in the Appendix G. Public Comments. The County addressed all comments received throughout the planning process and they were incorporated into the plan prior to final submission to FEMA.

Prior to meeting with each municipality, the Project Team encouraged local municipalities to invite a variety of participants to their local meeting, including, but not limited to, representation from the general public, municipality utility authorities, regional planning agencies, watershed associations, educational institutions, adjacent counties, and a variety of local officials (engineers, certified floodplain managers, CRS coordinators, local administration, etc.). The message throughout the planning process was to gather people with the local knowledge of current and future risk, existing capabilities and mechanisms, and the status of mitigation actions/the needs of future mitigation projects in order to make Monmouth County more resilient to future hazard events.

3.5 MULTI-JURISDICTIONAL PLANNING

The Monmouth County HMP was developed using a multi-jurisdictional approach to include all municipalities within Monmouth County. All jurisdictions are required to participate in the multi-jurisdictional planning process in order to have their own plan to be eligible for FEMA funding after a disaster. Local municipalities also have the legal authority to enforce compliance with land use planning and development issues.




Municipal input was the most structured, since a multi-jurisdictional plan is directed by municipal and county involvement. The seven tools listed below were distributed via email prior to each municipal meeting, distributed as hard copies during the local meetings, and posted to the project website in an effort to engage local municipalities, stakeholders, and the general public in this HMP update. The municipal maps, capability assessment, mitigation action worksheets, critical facility maps, and Repetitive Loss (RL)/Severe Repetitive Loss (SRL) maps are located in Appendix Volume I – Jurisdictional Information. Due to the sensitivity of the information on both the critical facility and RL/SRL maps and lists, those maps are not available in this version of the plan.

After each municipal meeting, the Project Team scanned the sign-in sheet, wrote meeting minutes, and updated previous HMP plan documents including the capability assessment, mitigation strategy, critical facility list, and RL/SRL lists, based on each municipal discussion. The Project Team returned the updated documents to each municipal point of contact to review and revise, which eventually were returned to the Project Team and placed in the municipal appendix. Coordination between the Project Team and local officials continued for over a year, ending only when the County submitted the final draft to FEMA.

Monmouth County HMP Goals and Hazards: Helps communities understand the HMP goals for both the Monmouth County HMP update and the State HMP update and the hazards profiled in this plan update compared to the 2015 update.


Figure 3.5 - 2 Monmouth County HMP Goals and Hazards Document (front and back)



lazord Identification Crosswalk Table							
2015 Hazards Profiled Hazards Profiled in Plan Update							
	Natural Hazards						
Coastal Frosion	Combined with Hurricane/Tropical						
	Storm/Nor'easter						
Dam Failure	Dam Failure						
Drought	Drought						
Earthquake	Earthquake						
Extreme Temperatures	Extreme Temperatures						
Extreme Wind	Combined with Hurricane/Tropical						
	Storm/Nor'eoster Combined with Hurricane/Tropical						
Flood	Storm/Nor'eoster						
	Combined with Hurricone/Tropical						
Hurricane & Tropical Storm	Storm/Nor'easter						
Landslide	Removed						
	Combined with Hurricane/Tropical						
Lightning	Storm/Nor'eoster						
	Combined with Hurricane/Tropical						
Nor easter	Storm/Nor'easter						
Storm Surge	Combined with Hurricane/Tropical						
storin surge	Storm/Nor'eoster						
Iornado	Tornado						
Tsunami	Combined with Hurricane/Tropical						
	Storm/Nor'eoster						
Wave Action	Combined with Hurricane/Tropical						
Wildfire	Wildfire						
Winter Storm	Winter Storm						
U.,	Hurricane/Tropical Storm/Nor'easter						
HU	Civil Unrest						
	Cyber Attack						
	Economic Collapse						
	Pandemic						
-	Power Failure						
	Terrorism						

Monmouth County HMP Brochure: Helps communities start brainstorming mitigation strategies that they want to address in plan by providing hazard mitigation funding assistance programs, the State's approach to repetitive loss, innovative mitigation ideas, and FEMA's resources to mitigate hazards.

Figure 3.5 - 3 Monmouth County HMP Brochure (front and back)





Municipal Maps: Visually displays flood hazard risk and vulnerability on a series of maps at the municipal level:

- 1. Base map depicting local land use;
- 2. FEMA's Special Flood Hazard Areas (SFHA);
- 3. National Oceanic and Atmospheric Administration's (NOAA) Sea Level Rise (SLR) data at 1 FT SRL (2050) and 3 FT SRL (2100);
- 4. Water Levels above Current Mean Higher High Water (MHHW) at 3 FT, 7 FT, and 12 FT inundation;
- 5. Critical facilities overlaying FEMA's SFHA;
- 6. Repetitive Loss (RL) properties and Severe Repetitive Loss (SRL) properties overlaying FEMA's SFHA.

The municipal maps for each municipality are available in the Appendix V.I – Jurisdictions. Due to the sensitivity of the information on both the critical facility and RL/SRL maps, those maps are not available in this version of the plan.

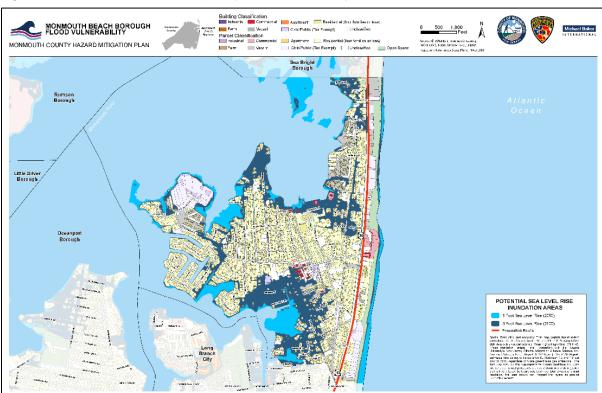


Figure 3.5 - 4 Municipal Map Depicting Flood Vulnerability

Capability Assessment: Collects information on local planning, regulatory, administrative, technical, fiscal, political, and resiliency capabilities that can be included in the countywide mitigation strategy. The capability assessment for each municipality is available in the Appendix V.I – Jurisdictions.

Mitigation Action Worksheets: Collects information on completed, ongoing, and new mitigation actions completed or that want to be completed by each municipality in order to reduce risk in their community. Each action has its own worksheet with an action name, category, type, description, HMP goal it

addresses, risk reduction, cost estimate, priority, timeline, potential funding source, action status, and more. The mitigation action list for each municipality is available in the Appendix V.I – Jurisdictions.

Critical Facilities: Collects information on emergency services, municipal buildings, utilities, communications, schools, religious institutions, historic properties, and cultural assets, in addition to if the facility is located in a SFHA. The Project Team asked each town to revise and update the critical facility list based on their definition of a critical facility. Due to the sensitivity of the information of a critical facility this list is not available to the public.


Repetitive Loss (RL) and Severe Repetitive Loss (SRL) Properties: Collects information on properties that are considered a RL or SRL based on the number of claims and total amount paid by FEMA. As part of this plan update, every municipality that currently has non-mitigated RL or SRL properties in their jurisdiction must have a mitigation action on how they plan to mitigate those properties, as required by the State HMP update.

After each municipal meeting, the Project Team scanned the sign-in sheet, wrote meeting minutes, and updated the previous plan documents including the capability assessment, mitigation actions, critical facility list, and RL/SRL lists based on each municipal discussion. The Project Team returned the updated documents to each town's point of contact to review and revise and send back to the team where the updated documents were placed in the appendix of this plan.

The stakeholders listed in **Table 3.4-1 Municipal Meeting Participation**, **by Jurisdiction** actively participated in the planning process through attendance at meetings, completion of assessment surveys, and/or submission of comments. Participants representing multiple jurisdictions are listed more than once. This list is not exhaustive in that it does not include members from the public that may have commented during public portions of meetings.

Table 3.5 - 1 Municipal Meeting Participation, by Jurisdiction

Jurisdiction	First Name	Last Name	Title			
Aberdeen	Joe	Barris	Monmouth County Assistant Director of Planning			
Township	Rick	Derechailo	OEM Coordinator/Chief of Police			
	Maxine	Rescorl	Deputy Clerk			
Allenhurst	Donna	Campagna	Administrator			
Borough	Matthew	Mariano	Engineer			
	Michael	McGlennon	Monmouth County Deputy OEM Coordinator			
	Michael	Schneider	Police Chief			
	Angela	Anthony	Councilwoman			
	Michael Drei		Councilman			
	John Elder		Councilman			
	Thomas Fritts Laurie Gavin		Council President			
			Municipal Clerk			
	Robert	Schmitt	Councilman			
	Robert	Stovinsky	Councilman			
	Greg	Westfall	Mayor			
Asbury Park City	Joe	Barris	Monmouth County Assistant Director of Planning			
	William	McClare	Superintendent of DPW			
	Robert	Bianchini	Deputy Director DPW			
	Michael	Capabianco	City Manager			
	Garrett	Giberson	OEM Coordinator			



Jurisdiction First Name Last Name		Last Name	Title		
	Kevin Keddy		Fire Chief		
	Michael	Manzella	Director of Transportation		
Atlantic Highlands	Adam	Hubeny	Administrator/OEM		
Borough	Joe	Barris	Monmouth County Assistant Director of Planning		
	Michael	Oppegaard	Monmouth County OEM Coordinator		
Avon-by-the-Sea	Ken	Child	OEM Coordinator		
Borough	Scott	Hauseit	Deputy Coordinator		
Ŭ	Kerry	McGuigan	Administrator		
Belmar Borough	Patricia	Fagan	Deputy Treasurer		
	Edward	Kirschenbaum	Administrator		
	April	Claudio	Clerk		
Bradley Beach	George	Bachar	OEM Coordinator		
Borough	Kelly	Barrett	Borough Administrator/Clerk		
Ŭ	Biagio	Cofone	Superintendent of DPW		
	Leonard	Guida	Chief of Police		
	Gail	Krzyzczuk	CFO		
	Terry	Wright	OEM Coordinator		
Brielle Borough	Elissa	Commins	Zoning Officer		
	Michael	Mechler	Lieutenant		
	Thomas	Nicol	Mayor		
	Thomas	Nolan	Administrator		
	Gary	Olsen	Chief of Police		
	Tim	Shaak	Councilman		
Colts Neck	Louis	Bader	Director of DPW		
Township	Mike	Burke	OEM Coordinator		
	Kathleen	Capristo	Township Administrator		
	Tom	Frank	Health Officer		
	Thom	Hennessy	Director of Recreation & Parks		
	Paul	Santucci	Chief of Police		
Deal/Loch	Stephen	Carasia	Borough Clerk/Administrator		
Arbour/Interlaken	James	Foley	Superintendent of Beaches		
	Matthew	Meriano	Engineer		
	Ronen	Neuman	Chief of Police		
	Lori	Reibrich	Administrator/Clerk		
	Matthew	Sharin	OEM Coordinator		
	Marilyn	Simons	Village Clerk		
Eatontown	Spencer	Carpenter	Director of Public Works		
Borough	Edward	Herrman	Borough Engineer		
Ŭ	Patricia	Kelly	Fire/First Aid Liaison/Council President		
	William	Lucia	Chief of Police		
	William	Mego	OEM Coordinator/Fire Chief		
	Cherron	Rountree	Borough Administrator		
	Anthony	Talerico	Mayor		
	Rudolph	Trask	OEM Deputy		
	Django	Wiegers	Construction Official		
	Stuart	Wiser	VP of Planning & Environmental Services		
Englishtown	Peter	Cooke	Chief of Police/OEM		
Borough	Tom	Herits	Engineer		
Fair Haven	Richard	Gardella	Borough Engineer		
Borough	Michael	McGlennon	Monmouth County Deputy OEM Coordinator		
=	Joseph	McGovern	Chief of Police/OEM		

Jurisdiction	First Name	Last Name	Title			
Farmingdale	James	Daly	Mayor			
Borough	Corinne	DiCorcia	Borough Clerk			
	Robert	Lewis	Deputy OEM			
	Michael	Romano	Council President			
Freehold Borough	Robbie	Bailey	Fire Chief			
_	Joseph	Bellina	Business Administrator			
	Sal	DeJesus	Superintendent			
	Craig	Dispenza	Police Chief			
	Diego	Flores	Police Sergeant			
	Joseph	Floudas	Water/Sewer Superintendent			
	Nolan	Higgins	Mayor			
	Margaret	Jahn	Health Officer			
	Sharon	Shutzer	Councilwoman			
	Henry	Stryker, III	OEM Coordinator			
	Michael	Sweetman	Engineer Aid			
	Matthew	Young	Construction Official			
Freehold	Matthew	Bryant	Assistant Township Engineer			
Township	Raymond	Piccolini	OEM Coordinator			
	Tim	White	Township Engineer			
Hazlet Township	Chris	Alcott	2nd Assistant Chief - Fire			
riaziet rewnemp	Tara	Corcoran-Clark	Hazlet Township Committeewoman			
	Thomas	Horner	OEM Coordinator			
	James	Mckay	Town Committee			
	Philip	Meehan	Chief of Police			
	Dennis	Pino	Administrator			
	Joseph	Sarro	Township Chief			
	Joseph	Schroeck	1st Assistant Chief - Fire			
	Ted	Wittke	Deputy Chief			
Highlands	Highlands Joe Barris		Monmouth County Assistant Director of Planning			
Borough	Joe	Blewitt	Fire Chief			
Dorougn	Kim	Gonzales	Borough Administrator			
	Pat	Mason	Highlands OEM			
	Michael	McGlennon	Monmouth County Deputy OEM Coordinator			
	David	Milmoe	Public Works Superintendent			
	Richard	O'Neil	Mayor			
	Doug	Rohmeyer	Borough Engineer			
	Bill	Siegle	Police			
Holmdel Township	Frank	Allocco	Captain PD			
Hollfluer rownship	Liz	Bird	Office Assistant			
	Bonnie	Heard	Township Engineer			
	Eric	Hernando	OEM Coordinator			
	John	Mullan	Chief of Police			
	Fran	Mullan	Township Engineer			
	Gerard	Paige	Grants Manager			
	Victor	Stevens	Director of DPW			
Hawall T 11	Emily	Trethewey	Township Engineer Office			
Howell Township	Shawn	Brennan	Deputy Coordinator			
	Victor	Cook	OEM Coordinator			
	Jon	Cordell	Deputy OEM Coordinator			
	Alison	Gee	Admin			
	Brian	Geoghegan	Township Manager			



Jurisdiction	First Name	Last Name	Title			
	Brian	Greenfield	Deputy Director DPW			
	Jim	Herrman	Deputy Manager/Director of Community Development			
	Matthew	Howard	Director of Land Use & Planning			
	Robert	Lewis	Fire Bureau Chief			
	Paul	Novello	Director of Public Works			
	Paul	Orlando	Construction Official			
	Mark	Pilecki	Captain			
	John	Storrow	Police Captain			
	Justin	Yost	Deputy Director of Community Development			
Keansburg	Fran	Mullan	Township Engineer			
Borough	Gerard	Paige	Grants Manager			
· ·	Ginger	Rogan	Deputy OEM			
	Edward	Striedl	CRS/CFM/Construction Official			
	Robert	Yuro	Engineer			
Keyport Borough	Joe	Barris	Monmouth County Assistant Director of Planning			
-71 3	Michele	Clark	Deputy Clerk			
	Michael	Ferm	Lieutenant			
	Stephen	Gallo	Administrator			
	Collette	Kennedy	Mayor			
	Ken	Krohl	OEM/FA			
	James	Lawson	Deputy OEM Coordinator			
	Michael	Oppegaard	Monmouth County OEM Coordinator			
	Michael	Scibetti	Assistant Coordinator			
	Joe	Sheridan	Councilman			
	Henry	Young	Fire Chief			
Lake	April	Claudio	Municipal Clerk			
Como/Belmar	Patricia	Fagan	Deputy Treasurer			
Corne, Bennai	Louise	Mekosh	Borough Administrator			
	Edward	Rieschenbaum	Borough Administrator			
Little Silver	Gregory	Blash	Borough Engineer			
Borough	Kimberly	Jungfer	Administrator			
Dorough	Francis	Salerno	OEM Coordinator			
	Daniel	Shaffery	Chief of Police			
Long Branch City	Buzz	Baldanza	DPW			
Long Dranch City	Susan	Catapano-Moore	CFM			
	Shirley	Charles	OEM			
	Stanley	Dziuba	OEM			
	George	Jackson	Business Administrator			
	Stan	Midose	Construction Official			
Manalapan	Tara	Lovrich	Township Administrator			
Township		Winckowski				
	Jim		Senior Project Manager Supervisor, Constr. Code Planning Zoning			
Manasquan Borough	Frank	DiRoma				
ьогоugri	Edward	Donovan	Mayor			
	Thomas	Flarity	Administrator			
	Tom	Schofield	Deputy Chief Fire Department			
	Chris	Tucker	Engineer Contain Police Ponertment			
Marillania	Nick	Tumminello	Captain Police Department			
Marlboro	Jonathan	Capp	Administrator			
Township	Bruce	Hall	Police Chief/OEM Coordinator			
	Kevin	Kane	Director of Community Development			
	Robert	Miller	Superintendent of Public Works			

Jurisdiction	First Name	Last Name	Title			
	Laura	Neumann	Engineer			
	Peter	Pezzullo	OEM Coordinator			
Matawan Borough	John	Applegate	DPW Director			
	Louis	Ferrara	Administrator			
Middletown	Barbara	Amodeo	OEM Secretary			
Township	Tara	Berson	Public Information Officer			
	Sanyogita	Chavan	Planning			
	Floyd	Goldstein	EMS/First Aid Chief			
	Lory	Hubbard	Assistant Director, Public Works			
	Joe	Kachinsky	Building Dept.& Floodplain Manager			
	Colleen	Lapp	Chief Financial Officer			
	Ted	Maloney	Twp. Engineer & Director of Public Works			
	Lynn	Mattei	Purchasing Director			
	Tony	Mercantante	Township Administrator			
	Tony	Perry	mayor			
	Maureen	Raisch	Mayor's Assistant			
	Charlie	Rogers	OEM Coordinator			
	Steve	Schweizer	Fire Chief			
	Robert	Stefanski	Deputy Police Chief			
	Jessie	Ticino	Assistant Public Information Officer			
	Jim	VanNest	OEM Deputy Coordinator/Assistant Twp. Administrator			
	Craig	Weber	Police Chief			
	Vic	Wymbs	Assistant Director, Public Works			
Millstone	Kathleen	Hart	Deputy Municipal Clerk			
Township	Michael	Kuczinski	Committee / OEM Coordinator			
	Fiore	Masci	Mayor			
	Matt	Shafai	Township Engineer			
	Daniel	Specht	Public Works Coordinator			
	Roger	Staib	Business Administrator			
Monmouth Beach	Joe	Chirichello	Monmouth Beach Public Works			
Borough	Don	Clare	Construction Official			
Dorougii	Bonnie	Heard	Borough Engineer - Engineer Zoning Officer			
	Sue	Howard	Mayor			
	Edward	Junquet	OEM Deputy Coordinator			
	Aaron	Rock	OEM Deputy Coordinator			
	Emily	Trethewey	Borough Engineers Office Staff Design			
	Dana	Webb	Engineering Support Tech			
	Judy	Wilson	Borough Administrator			
Neptune City	Keith	Mitchell	Police Captain / OEM Deputy Coordinator			
першне спу		Russell	Borough Administrator			
	Bryan	Shafai	9			
Nontuna Tawashin	Matt		Engineer			
Neptune Township	Mark	Balzarano	DPW Director			
	Joe	Barris	Monmouth County Assistant Director of Planning			
	Michael	Bascom	OEM Coordinator			
	Kyle	Bascom	PIO			
	Randy	Bishop	Director			
	John	Bleck	Assistant Super			
	Steve	Colombo	Operations Director			
	Michael	DiLeo	Deputy Coordinator			
	Bill	Doolittle	Construction Official			
	Ed	Finley	Harbor Master			



Michael Baker International. We Make a Difference.

Jurisdiction First Name Last Name		Last Name	Title			
	Joseph	May	Engineer / DPW Director			
	John	Spalthoff	Superintendent			
	Casey	Williams	DEP Coordinator			
Tinton Falls	Tom	Neff	Borough Engineer			
Union Beach	Dennis	Dayback	Borough Engineer CFM			
Borough	Robert	Howard	Borough Administrator			
	John	Perrone	OEM Coordinator			
	Albin	Wicki	Council President			
Upper Freehold	Sal	Fioreno	DPW Chief			
Township	Dianne	Kelly	Administrator			
	James	Rosenbauer	OEM Coordinator			
	Dana	Taylor	Assistant Administrator			
Wall Township	Ken	Brown	Chief of Police / OEM			
	Greg	Carpino	Captain			
	Jack	Gramlich	Sargent / OEM APC			
	Michael	Hurden	Lieutenant / OEM DC			
	Joseph	Lentini	Director of Public Works			
	George	Newberry	Deputy Mayor			
West Long Branch	Steven	Cioffi	OEM Coordinator			
Borough	Stephanie	Dollinger	Administrator			
	Fran	Mullan	Borough Engineer			
	Gerald	Paige	Grants Manager			
	Earl	Reed	Director of Public Works			

Table 3.5-2 Municipal Participation in HMP Planning Process, by Jurisdiction lists jurisdictional participation in the HMP, including attendance at the OEM Coordinators meetings and individual municipal meetings, and coordination on the municipal documents. All 53 municipalities in Monmouth County participated in this HMP update, thus achieving 100 percent participation.

Table 3.5 - 2 Municipal Participation in HMP Planning Process, by Jurisdiction

Jurisdiction	Meetings			Updated Worksheets			
	Steering Committee	Kick-Off	Individual Municipal	Capability Assessment	Mitigation Actions	Critical Facility List	RL/SRL List
Aberdeen Township		Х	Х	X	X	Χ	Х
Allenhurst Borough			X	X	X	Χ	N/A
Allentown Borough		Х	Х	X	X	Χ	N/A
Asbury Park City		Х	Х	X	X	Χ	Х
Atlantic Highlands Borough	Х	Х	Х	X	X	Χ	Х
Avon-by-the-Sea Borough		Х	Х	X	X	Χ	Х
Belmar Borough		Х	Х	X	X	Χ	Х
Bradley Beach Borough		Х	Х	X	X	Χ	Х
Brielle Borough		Х	Х	X	X	Χ	Х
Colts Neck Township		Х	Х	X	X	Χ	Х
Deal Borough		Х	X	X	Х	Χ	Х
Eatontown Borough		Х	Х	Х	Х	Х	Х
Englishtown Borough			Х	Х	Х	Х	Х
Fair Haven Borough			Х	Х	Х	Х	N/A
Farmingdale Borough			Х	Х	X	Χ	N/A



Michael Baker International. We Make a Difference.